R/W No: Aitkin County

#### **ENBRIDGE ENERGY, LIMITED PARTNERSHIP**

#### TEMPORARY ACCESS ROAD LEASE

THIS TEMPORARY ACCESS ROAD LEASE ("Lease"), effective as of the	lav
of 20, is entered into by and between the undersigned, whether one	e or
more ("Lessor"), and Enbridge Energy, Limited Partnership, a Delaware limited partnership with	an
office located at 119 North 25th Street East, Superior, Wisconsin 54880, its contractors, success	ors
and assigns ("Lessee"); whereby Lessor, for and in consideration of Ninety Thousand Thi	ree
Hundred Thirty and 00/100ths Dollars (\$90,330.00) cash in hand paid, sufficiency and receipt	of
which is hereby acknowledged, does hereby lease to Lessee, land owned by Lessor in Aitl	kin
County, Minnesota, as described in Exhibits A attached hereto and incorporated by referen	)CE
("Land"). This Agreement shall be freely assignable by Lessee. Upon sale of any portion of t	he
Land, Lessor shall fully disclose to any buyer the existence of this Agreement. This Agreement	ant
shall be binding on and inure to the benefit of the parties and their successors and assigns. Less	SOF
shall provide written notice to Lessee 30 days in advance of any change in title or ownership to t	ha
Land or any other of Lessor's property that may affect this Lease.	.110
The state of the bound of the b	

Said Land will be used by Lessee for the construction of a temporary access road ("Road") as generally depicted in the attached Exhibit B for access to and from Lessee's construction area in connection with Lessee's pipeline construction project. Upon completion of the pipeline construction and associated cleanup and restoration of the construction area, Lessee agrees to repair any existing road used and/or remove any built Road and restore as best as practicable that part of said Land used by Lessee to the pre-existing conditions. Lessee further agrees to compensate Lessor for damages caused by Lessee during the use of said Land that are not repaired by Lessee in accordance with this Lease.

Upon completing the removal of said Road and the restoration of said Land or, in the alternative, compensating Lessor for damages caused by Lessee's use of said Land, Lessee's use of said Land as an established access road shall cease unless Lessee and Lessor agree in writing otherwise.

The term of this Lease shall commence upon its full execution and shall continue through completion of the pipeline construction, associated cleanup and restoration of the construction area, or in the alternative, compensating Lessor for damages caused by Lessee's use of said Land. Lessee may in its sole discretion extend the term of this Lease for additional one-year periods under the same terms and conditions stated herein, including without limitation an additional payment for each subsequent term of the same consideration provided herein, by giving written notice to Lessor prior to the completion of the then current term.

This Lease may be executed in multiple counterparts, each of which shall be deemed an original and all of which shall constitute one and the same instrument, with the same effect as though each party had executed the same instrument.

[Signatures follow on next page]

LESSEE:	LESSOR:
ENBRIDGE ENERGY, LIMITED PARTNERSHIP	Aitkin County, Minnesota
John McKay Authorized Agent	By: Print Name: Title:
	By:
	Print Name:

This Exhibit A is attached to and made a part of this Temporary Access Road Lease between, **Aitkin County, Minnesota** (Lessor) and Enbridge Energy, Limited Partnership (Lessee).

## LESSOR'S PROPERTY LEGAL DESCRIPTION (Lessor's Land):

NW¼ of SW¼, Section 27, Township 51, Range 27, S½ of SW¼, Section 27, Township 51, Range 27, S½ of SE¼, Section 27, Township 51, Range 27, AND NE¼ of SW¼, Section 27, Township 51, Range 27, NE¼ of SE¼, Section 27, Township 51, Range 27, NW¼ of SE¼, Section 27, Township 51, Range 27, Aitkin County, Minnesota.

Parcel Identification Number (P.I.N.): **54-0-028200** Tract No. **MN-AI-C5-004.000** Access Road No. **AR397** 

#### TEMPORARY ACCESS ROAD DESCRIPTION:



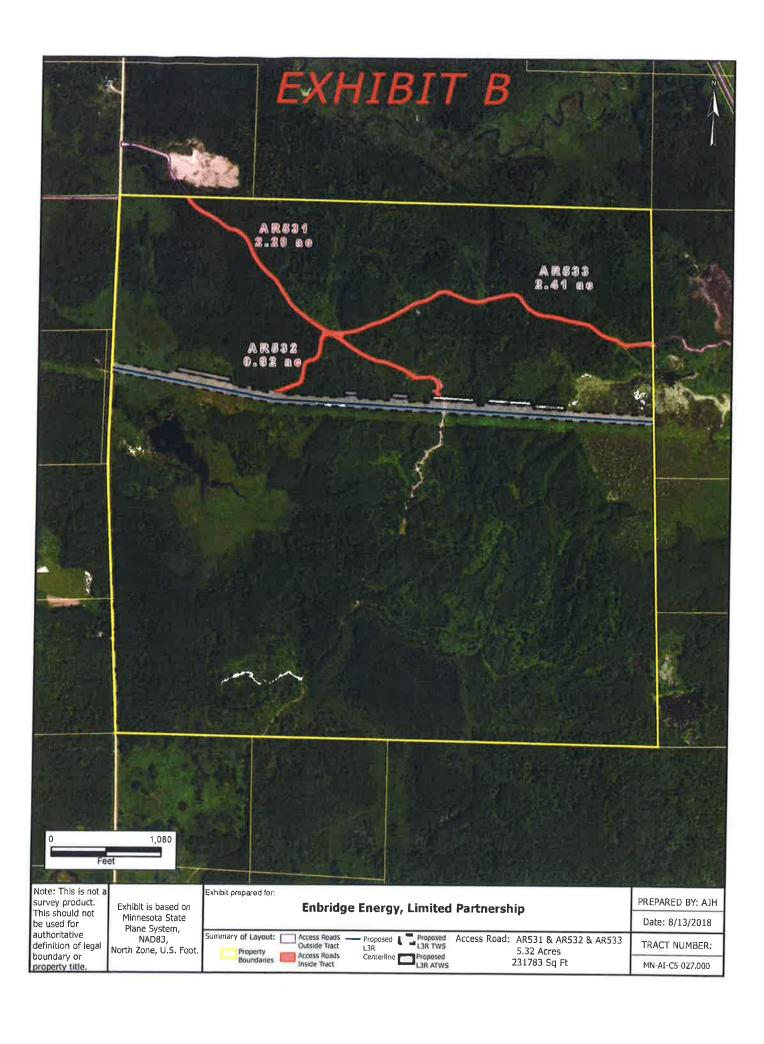
This Exhibit A is attached to and made a part of this Temporary Access Road Lease between, **Aitkin County, Minnesota** (Lessor) and Enbridge Energy, Limited Partnership (Lessee).

## LESSOR'S PROPERTY LEGAL DESCRIPTION (Lessor's Land):

SW¼ of SW¼, SE¼ of SW¼, Section 32, Township 51, Range 26.
NW¼ of NW¼, SW¼ of NW¼, Section 32, Township 51, Range 26.
NE¼ of NE¼, NW¼ of NE¼, SW¼ of NE¼, SE¼ of NE¼, NE¼ of NW¼, SE¼ of NW¼, NE¼ of SW¼, NW¼ of SW¼, NE¼ of SE¼, SW¼ of SE¼, Section 32, Township 51, Range 26. All of Section 32, Township 51, Range 26, Aitkin County, Minnesota.

Parcel Identification Number (P.I.N.): 20-0-051600 Tract No. MN-AI-C5-027.000 Access Road No. AR531 and AR532

#### TEMPORARY ACCESS ROAD DESCRIPTION:



This Exhibit A is attached to and made a part of this Temporary Access Road Lease between, **Aitkin County, Minnesota** (Lessor) and Enbridge Energy, Limited Partnership (Lessee).

## LESSOR'S PROPERTY LEGAL DESCRIPTION (Lessor's Land):

The Southwest Quarter of the Southwest Quarter (SW¼ of SW¼), in Section Twenty-nine (29), Township Fifty-one (51) North, Range Twenty-six (26) West of the Fourth P.M., Aitkin County, Minnesota.

Parcel Identification Number (P.I.N.): 20-0-047700 Tract No. MN-AI-C5-027.400 Access Road No. AR531

## **TEMPORARY ACCESS ROAD DESCRIPTION:**



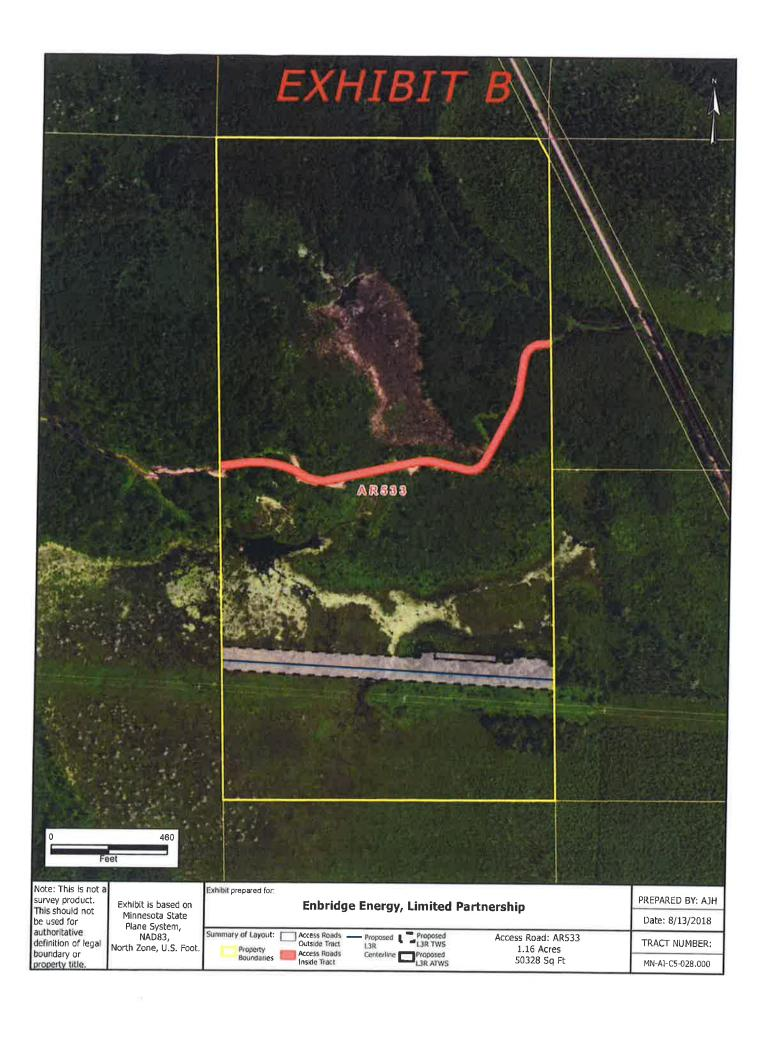
This Exhibit A is attached to and made a part of this Temporary Access Road Lease between, **Aitkin County, Minnesota** (Lessor) and Enbridge Energy, Limited Partnership (Lessee).

## LESSOR'S PROPERTY LEGAL DESCRIPTION (Lessor's Land):

NW¼ of NW¼, SW¼ of NW¼, Section 33, Township 51, Range 26, Aitkin County, Minnesota.

Parcel Identification Number (P.I.N.): 20-0-053700 Tract No. MN-AI-C5-028.000 Access Road No. AR533

#### **TEMPORARY ACCESS ROAD DESCRIPTION:**



This Exhibit A is attached to and made a part of this Temporary Access Road Lease between, **Aitkin County, Minnesota** (Lessor) and Enbridge Energy, Limited Partnership (Lessee).

#### LESSOR'S PROPERTY LEGAL DESCRIPTION (Lessor's Land):

The old Soo Line Railroad Right of Way in the SE¼ of NW¼, Section 33, Township 51, Range 26, Aitkin County, Minnesota.

Parcel Identification Number (P.I.N.): 20-0-053902 Tract No. MN-AI-C5-030.000TR Access Road No. AR533 and AR701

#### **TEMPORARY ACCESS ROAD DESCRIPTION:**



This Exhibit A is attached to and made a part of this Temporary Access Road Lease between, **Aitkin County, Minnesota** (Lessor) and Enbridge Energy, Limited Partnership (Lessee).

# LESSOR'S PROPERTY LEGAL DESCRIPTION (Lessor's Land):

NE% of NW% less right of way, Section 33, Township 51, Range 26, Aitkin County, Minnesota.

Parcel Identification Number (P.I.N.): 20-0-053600 Tract No. MN-AI-C5-029.001 Access Road No. AR533

#### TEMPORARY ACCESS ROAD DESCRIPTION:

This Exhibit A is attached to and made a part of this Temporary Access Road Lease between, **Aitkin County, Minnesota** (Lessor) and Enbridge Energy, Limited Partnership (Lessee).

# LESSOR'S PROPERTY LEGAL DESCRIPTION (Lessor's Land):

A strip of land of varying width, being the former right of way and station ground property of the Soo Line Railroad Company's so-called Moose Lake to Schley branch line in the NE1/4 NW1/4, Section 33, Township 51 Range 26, Aitkin County, Minnesota.

Parcel Identification Number (P.I.N.): 20-0-053602
Tract No. MN-AI-C5-034.000TR
Access Road No. AR533 and AR624

#### TEMPORARY ACCESS ROAD DESCRIPTION:



This Exhibit A is attached to and made a part of this Temporary Access Road Lease between, **Aitkin County, Minnesota** (Lessor) and Enbridge Energy, Limited Partnership (Lessee).

# LESSOR'S PROPERTY LEGAL DESCRIPTION (Lessor's Land):

The old Soo Line Railroad Right of Way in the Southwest Quarter of the Southwest Quarter (SW% of SW%), Section 28, Township 51, Range 26, Aitkin County, Minnesota.

Parcel Identification Number (P.I.N.): 20-0-046002 Tract No. MN-AI-C5-034.101 Access Road No. AR624

## **TEMPORARY ACCESS ROAD DESCRIPTION:**



This Exhibit A is attached to and made a part of this Temporary Access Road Lease between, **Aitkin County, Minnesota** (Lessor) and Enbridge Energy, Limited Partnership (Lessee).

## LESSOR'S PROPERTY LEGAL DESCRIPTION (Lessor's Land):

The old Soo Line Railroad Right of Way in the Southeast Quarter of the Southwest Quarter (SE¼ of SW¼), Section 28, Township 51, Range 26, Aitkin County, Minnesota.

Parcel Identification Number (P.I.N.): 20-0-046102 Tract No. MN-AI-C5-034.102 Access Road No. AR624

#### TEMPORARY ACCESS ROAD DESCRIPTION:



This Exhibit A is attached to and made a part of this Temporary Access Road Lease between, **Aitkin County, Minnesota** (Lessor) and Enbridge Energy, Limited Partnership (Lessee).

# LESSOR'S PROPERTY LEGAL DESCRIPTION (Lessor's Land):

The old Soo Line Railroad Right of Way in the Northeast Quarter of the Southeast Quarter (NE¼ of SE¼), Section 29, Township 51, Range 26, Aitkin County, Minnesota.

Parcel Identification Number (P.I.N.): 20-0-047902 Tract No. MN-AI-C5-034.105 Access Road No. AR624

## **TEMPORARY ACCESS ROAD DESCRIPTION:**



This Exhibit A is attached to and made a part of this Temporary Access Road Lease between, **Aitkin County, Minnesota** (Lessor) and Enbridge Energy, Limited Partnership (Lessee).

#### LESSOR'S PROPERTY LEGAL DESCRIPTION (Lessor's Land):

The old Soo Line Railroad Right of Way in the Northwest Quarter of the Southwest Quarter (NW¼ of SW¼), Section 28, Township 51, Range 26, Aitkin County, Minnesota.

Parcel Identification Number (P.I.N.): 20-0-045902 Tract No. MN-AI-C5-034.106 Access Road No. AR624

#### **TEMPORARY ACCESS ROAD DESCRIPTION:**



This Exhibit A is attached to and made a part of this Temporary Access Road Lease between, **Aitkin County, Minnesota** (Lessor) and Enbridge Energy, Limited Partnership (Lessee).

# LESSOR'S PROPERTY LEGAL DESCRIPTION (Lessor's Land):

The old Soo Line Railroad Right of Way in the Northwest Quarter of the Northeast Quarter (NW¼ of NE¼), Section 29, Township 51, Range 26, Aitkin County, Minnesota.

Parcel Identification Number (P.I.N.): 20-0-046603 Tract No. MN-AI-C5-034.112 Access Road No. AR624

#### TEMPORARY ACCESS ROAD DESCRIPTION:



This Exhibit A is attached to and made a part of this Temporary Access Road Lease between, **Aitkin County, Minnesota** (Lessor) and Enbridge Energy, Limited Partnership (Lessee).

## LESSOR'S PROPERTY LEGAL DESCRIPTION (Lessor's Land):

The old Soo Line Railroad Right of Way in the Northeast Quarter of the Northeast Quarter (NE¼ of NE¼), Section 29, Township 51, Range 26, Aitkin County, Minnesota.

Parcel Identification Number (P.I.N.): 20-0-046602 Tract No. MN-AI-C5-034.113 Access Road No. AR624

#### **TEMPORARY ACCESS ROAD DESCRIPTION:**



This Exhibit A is attached to and made a part of this Temporary Access Road Lease between, **Aitkin County, Minnesota** (Lessor) and Enbridge Energy, Limited Partnership (Lessee).

## LESSOR'S PROPERTY LEGAL DESCRIPTION (Lessor's Land):

The old Soo Line Railroad Right of Way in the Southwest Quarter of the Southeast Quarter (SW¼ of SE¼), Section 20, Township 51, Range 26, Aitkin County, Minnesota.

Parcel Identification Number (P.I.N.): **54-0-028200** Tract No. **MN-AI-C5-034.116** Access Road No. **AR624** 

#### **TEMPORARY ACCESS ROAD DESCRIPTION:**



This Exhibit A is attached to and made a part of this Temporary Access Road Lease between, **Aitkin County, Minnesota** (Lessor) and Enbridge Energy, Limited Partnership (Lessee).

## LESSOR'S PROPERTY LEGAL DESCRIPTION (Lessor's Land):

The old Soo Line Railroad Right of Way in the Northeast Quarter of the Southwest Quarter (NE¼ of SW¼), Section 20, Township 51, Range 26, Aitkin County, Minnesota.

Parcel Identification Number (P.I.N.): 20-0-032002 Tract No. MN-AI-C5-034.118 Access Road No. AR624

#### **TEMPORARY ACCESS ROAD DESCRIPTION:**



This Exhibit A is attached to and made a part of this Temporary Access Road Lease between, **Aitkin County, Minnesota** (Lessor) and Enbridge Energy, Limited Partnership (Lessee).

## LESSOR'S PROPERTY LEGAL DESCRIPTION (Lessor's Land):

The old Soo Line Railroad Right of Way in the Northwest Quarter of the Southeast Quarter (NW¼ of SE¼), Section 20, Township 51, Range 26, Aitkin County, Minnesota.

Parcel Identification Number (P.I.N.): 20-0-032602 Tract No. MN-AI-C5-034.121 Access Road No. AR624

#### **TEMPORARY ACCESS ROAD DESCRIPTION:**



This Exhibit A is attached to and made a part of this Temporary Access Road Lease between, **Aitkin County, Minnesota** (Lessor) and Enbridge Energy, Limited Partnership (Lessee).

## LESSOR'S PROPERTY LEGAL DESCRIPTION (Lessor's Land):

The old Soo Line Railroad Right of Way in the Southeast Quarter of the Northwest Quarter (SE¼ of NW¼), Section 20 Township 51, Range 26, Aitkin County, Minnesota.

Parcel Identification Number (P.I.N.): 20-0-031702 Tract No. MN-AI-C5-034.124 Access Road No. AR624

#### TEMPORARY ACCESS ROAD DESCRIPTION:




This Exhibit A is attached to and made a part of this Temporary Access Road Lease between, **Aitkin County, Minnesota** (Lessor) and Enbridge Energy, Limited Partnership (Lessee).

# LESSOR'S PROPERTY LEGAL DESCRIPTION (Lessor's Land):

The old Soo Line Railroad Right of Way in the Southwest Quarter of the Northwest Quarter (SW¼ of NW¼), less .20 AC, Section 20 Township 51, Range 26, Aitkin County, Minnesota.

Parcel Identification Number (P.I.N.): 20-0-031602 Tract No. MN-AI-C5-034.126 Access Road No. AR624

## **TEMPORARY ACCESS ROAD DESCRIPTION:**



This Exhibit A is attached to and made a part of this Temporary Access Road Lease between, **Aitkin County, Minnesota** (Lessor) and Enbridge Energy, Limited Partnership (Lessee).

# LESSOR'S PROPERTY LEGAL DESCRIPTION (Lessor's Land):

The old Soo Line Railroad Right of Way in the Northeast Quarter of the Southwest Quarter (NE¼ of SW¼), Section 33, Township 51, Range 26, Aitkin County, Minnesota.

Parcel Identification Number (P.I.N.): 20-0-054002 Tract No. MN-AI-C5-030.300TR Access Road No. AR701

# **TEMPORARY ACCESS ROAD DESCRIPTION:**



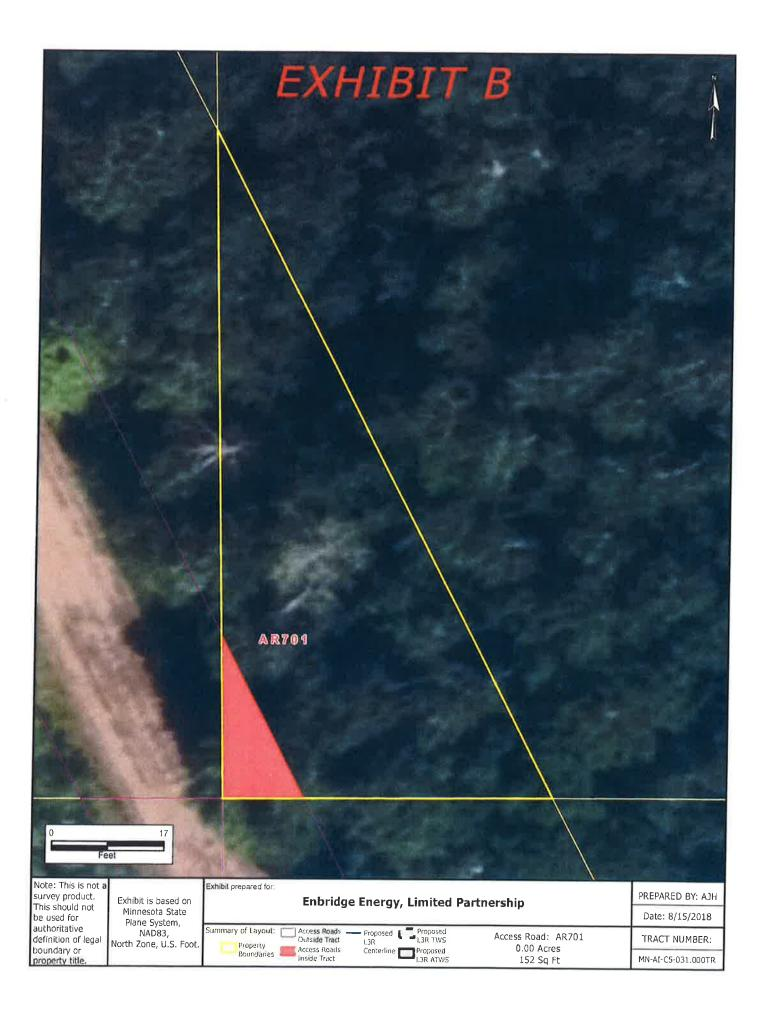
This Exhibit A is attached to and made a part of this Temporary Access Road Lease between, **Aitkin County, Minnesota** (Lessor) and Enbridge Energy, Limited Partnership (Lessee).

# LESSOR'S PROPERTY LEGAL DESCRIPTION (Lessor's Land):

The old Soo Line Railroad Right of Way in the Southwest Quarter of the Northeast Quarter (SW¼ of NE¼), Section 33, Township 51, Range 26, Aitkin County, Minnesota.

Parcel Identification Number (P.I.N.): 20-0-053402
Tract No. MN-AI-C5-031.000TR
Access Road No. AR701

# **TEMPORARY ACCESS ROAD DESCRIPTION:**



This Exhibit A is attached to and made a part of this Temporary Access Road Lease between, **Aitkin County, Minnesota** (Lessor) and Enbridge Energy, Limited Partnership (Lessee).

# LESSOR'S PROPERTY LEGAL DESCRIPTION (Lessor's Land):

The old Soo Line Railroad Right of Way in the Northwest Quarter of the Southeast Quarter (NW¼ of SE¼), Section 33, Township 51, Range 26, Aitkin County, Minnesota.

Parcel Identification Number (P.I.N.): 20-0-054502
Tract No. MN-AI-C5-032.000TR
Access Road No. AR701

### **TEMPORARY ACCESS ROAD DESCRIPTION:**



This Exhibit A is attached to and made a part of this Temporary Access Road Lease between, **Aitkin County, Minnesota** (Lessor) and Enbridge Energy, Limited Partnership (Lessee).

# LESSOR'S PROPERTY LEGAL DESCRIPTION (Lessor's Land):

The old Soo Line Railroad Right of Way in the Southwest Quarter of the Southeast Quarter (SW¼ of SE¼), Section 33, Township 51, Range 26, Aitkin County, Minnesota.

Parcel Identification Number (P.I.N.): 20-0-054602 Tract No. MN-AI-C5-033.000TR Access Road No. AR701

#### TEMPORARY ACCESS ROAD DESCRIPTION:



This Exhibit A is attached to and made a part of this Temporary Access Road Lease between, **Aitkin County, Minnesota** (Lessor) and Enbridge Energy, Limited Partnership (Lessee).

# LESSOR'S PROPERTY LEGAL DESCRIPTION (Lessor's Land):

The old Soo Line Railroad Right of Way in Lot 1 (Northeast Quarter of the Northeast Quarter - NE¼ of NE¼), Section 4, Township 50, Range 26, Aitkin County, Minnesota.

Parcel Identification Number (P.I.N.): 50-0-004902 Tract No. MN-AI-C5-035.000TR Access Road No. AR701

### **TEMPORARY ACCESS ROAD DESCRIPTION:**



This Exhibit A is attached to and made a part of this Temporary Access Road Lease between, **Aitkin County, Minnesota** (Lessor) and Enbridge Energy, Limited Partnership (Lessee).

# LESSOR'S PROPERTY LEGAL DESCRIPTION (Lessor's Land):

The old Soo Line Railroad Right of Way in the Southeast Quarter of the Northeast Quarter (SE¼ of NE¼), Section 4, Township 50, Range 26, Aitkin County, Minnesota.

Parcel Identification Number (P.I.N.): 50-0-005202 Tract No. MN-AI-C5-036.000TR Access Road No. AR701

### **TEMPORARY ACCESS ROAD DESCRIPTION:**



This Exhibit A is attached to and made a part of this Temporary Access Road Lease between, **Aitkin County, Minnesota** (Lessor) and Enbridge Energy, Limited Partnership (Lessee).

# LESSOR'S PROPERTY LEGAL DESCRIPTION (Lessor's Land):

The old Soo Line Railroad Right of Way in the Southwest Quarter of the Northwest Quarter (SW¼ of NW¼), Section 3, Township 50, Range 26, Aitkin County, Minnesota.

Parcel Identification Number (P.I.N.): 50-0-003902
Tract No. MN-AI-C5-038.000TR
Access Road No. AR701

## **TEMPORARY ACCESS ROAD DESCRIPTION:**



This Exhibit A is attached to and made a part of this Temporary Access Road Lease between, **Aitkin County, Minnesota** (Lessor) and Enbridge Energy, Limited Partnership (Lessee).

# LESSOR'S PROPERTY LEGAL DESCRIPTION (Lessor's Land):

The old Soo Line Railroad Right of Way in the Northwest Quarter of the Southwest Quarter (NW¼ of SW¼), Section 3, Township 50, Range 26, Aitkin County, Minnesota.

Parcel Identification Number (P.I.N.): 50-0-004202 Tract No. MN-AI-C5-040.000TR Access Road No. AR701

### TEMPORARY ACCESS ROAD DESCRIPTION:



This Exhibit A is attached to and made a part of this Temporary Access Road Lease between, **Aitkin County, Minnesota** (Lessor) and Enbridge Energy, Limited Partnership (Lessee).

# LESSOR'S PROPERTY LEGAL DESCRIPTION (Lessor's Land):

The old Soo Line Railroad Right of Way in the Southwest Quarter of the Southwest Quarter (SW¼ of SW¼), Section 3, Township 50, Range 26, Aitkin County, Minnesota.

Parcel Identification Number (P.I.N.): 50-0-004302 Tract No. MN-AI-C5-042.000TR Access Road No. AR701

## **TEMPORARY ACCESS ROAD DESCRIPTION:**



This Exhibit A is attached to and made a part of this Temporary Access Road Lease between, **Aitkin County, Minnesota** (Lessor) and Enbridge Energy, Limited Partnership (Lessee).

# LESSOR'S PROPERTY LEGAL DESCRIPTION (Lessor's Land):

The old Soo Line Railroad Right of Way in the Southeast Quarter of the Southwest Quarter (SE¼ of SW¼), Section 3, Township 50, Range 26, Aitkin County, Minnesota.

Parcel Identification Number (P.I.N.): 50-0-004402 Tract No. MN-AI-C5-044.000TR Access Road No. AR701

## **TEMPORARY ACCESS ROAD DESCRIPTION:**



This Exhibit A is attached to and made a part of this Temporary Access Road Lease between, **Aitkin County, Minnesota** (Lessor) and Enbridge Energy, Limited Partnership (Lessee).

# LESSOR'S PROPERTY LEGAL DESCRIPTION (Lessor's Land):

The old Soo Line Railroad Right of Way in the Northeast Quarter of the Northwest Quarter (NE¼ of NW¼), Section 10, Township 50, Range 26, Aitkin County, Minnesota.

Parcel Identification Number (P.I.N.): 50-0-014902 Tract No. MN-AI-C5-045.000TR Access Road No. AR701

#### **TEMPORARY ACCESS ROAD DESCRIPTION:**



This Exhibit A is attached to and made a part of this Temporary Access Road Lease between, **Aitkin County, Minnesota** (Lessor) and Enbridge Energy, Limited Partnership (Lessee).

# LESSOR'S PROPERTY LEGAL DESCRIPTION (Lessor's Land):

The old Soo Line Railroad Right of Way in the Southeast Quarter of the Northwest Quarter (SE¼ of NW¼), Section 10, Township 50, Range 26, Aitkin County, Minnesota.

Parcel Identification Number (P.I.N.): 50-0-015202 Tract No. MN-AI-C5-046.000TR Access Road No. AR701

## **TEMPORARY ACCESS ROAD DESCRIPTION:**



This Exhibit A is attached to and made a part of this Temporary Access Road Lease between, **Aitkin County, Minnesota** (Lessor) and Enbridge Energy, Limited Partnership (Lessee).

# LESSOR'S PROPERTY LEGAL DESCRIPTION (Lessor's Land):

The old Soo Line Railroad Right of Way in the Southwest Quarter of the Northeast Quarter (SW¼ of NE¼), Section 10, Township 50, Range 26, Aitkin County, Minnesota.

Parcel Identification Number (P.I.N.): 50-0-014702 Tract No. MN-AI-C5-047.000TR Access Road No. AR701

### **TEMPORARY ACCESS ROAD DESCRIPTION:**



This Exhibit A is attached to and made a part of this Temporary Access Road Lease between, **Aitkin County, Minnesota** (Lessor) and Enbridge Energy, Limited Partnership (Lessee).

# LESSOR'S PROPERTY LEGAL DESCRIPTION (Lessor's Land):

The old Soo Line Railroad Right of Way in the Northwest Quarter of the Southeast Quarter (NW¼ of SE¼), Section 10, Township 50, Range 26, Aitkin County, Minnesota.

Parcel Identification Number (P.I.N.): 50-0-015802 Tract No. MN-AI-C5-048.000TR Access Road No. AR701

## **TEMPORARY ACCESS ROAD DESCRIPTION:**



This Exhibit A is attached to and made a part of this Temporary Access Road Lease between, **Aitkin County, Minnesota** (Lessor) and Enbridge Energy, Limited Partnership (Lessee).

# LESSOR'S PROPERTY LEGAL DESCRIPTION (Lessor's Land):

The old Soo Line Railroad Right of Way in the Southwest Quarter of the Southeast Quarter (SW¼ of SE¼), Section 10, Township 50, Range 26, Aitkin County, Minnesota.

Parcel Identification Number (P.I.N.): 50-0-015902 Tract No. MN-AI-C5-049.000TR Access Road No. AR701

### **TEMPORARY ACCESS ROAD DESCRIPTION:**



This Exhibit A is attached to and made a part of this Temporary Access Road Lease between, **Aitkin County, Minnesota** (Lessor) and Enbridge Energy, Limited Partnership (Lessee).

# LESSOR'S PROPERTY LEGAL DESCRIPTION (Lessor's Land):

The old Soo Line Railroad Right of Way in the Southeast Quarter of the Southeast Quarter (SE¼ of SE¼), Section 10, Township 50, Range 26, Aitkin County, Minnesota.

Parcel Identification Number (P.I.N.): 50-0-016002 Tract No. MN-AI-C5-050.000TR Access Road No. AR701

### **TEMPORARY ACCESS ROAD DESCRIPTION:**



This Exhibit A is attached to and made a part of this Temporary Access Road Lease between, **Aitkin County, Minnesota** (Lessor) and Enbridge Energy, Limited Partnership (Lessee).

# LESSOR'S PROPERTY LEGAL DESCRIPTION (Lessor's Land):

The old Soo Line Railroad Right of Way in the Northeast Quarter of the Northeast Quarter (NE¼ of NE¼), Section 15, Township 50, Range 26, Aitkin County, Minnesota.

Parcel Identification Number (P.I.N.): 50-0-022502 Tract No. MN-AI-C5-051.000TR Access Road No. AR701

### **TEMPORARY ACCESS ROAD DESCRIPTION:**



This Exhibit A is attached to and made a part of this Temporary Access Road Lease between, **Aitkin County, Minnesota** (Lessor) and Enbridge Energy, Limited Partnership (Lessee).

# LESSOR'S PROPERTY LEGAL DESCRIPTION (Lessor's Land):

Northwest Quarter of Southwest Quarter (NW¼ of SW¼) of Section Eleven (11), Township Fifty (50), Range Twenty-five (25); Together with and subject to an easement for ingress and egress as set forth in Document No. 292940, Aitkin County, Minnesota.

Parcel Identification Number (P.I.N.): 47-0-017200 Tract No. MN-AI-052.008 Access Road No. AR539

### **TEMPORARY ACCESS ROAD DESCRIPTION:**



This Exhibit A is attached to and made a part of this Temporary Access Road Lease between, **Aitkin County, Minnesota** (Lessor) and Enbridge Energy, Limited Partnership (Lessee).

## LESSOR'S PROPERTY LEGAL DESCRIPTION (Lessor's Land):

Southwest Quarter of Southwest Quarter (SW¼ of SW¼) of Section Eleven (11), Township Fifty (50), Range Twenty-five (25); Together with and subject to an easement for ingress and egress as set forth in Document No. 292940, Aitkin County, Minnesota.

Parcel Identification Number (P.I.N.): **47-0-017300** Tract No. **MN-AI-052.009** Access Road No. **AR539** 

### **TEMPORARY ACCESS ROAD DESCRIPTION:**



This Exhibit A is attached to and made a part of this Temporary Access Road Lease between, **Aitkin County, Minnesota** (Lessor) and Enbridge Energy, Limited Partnership (Lessee).

# LESSOR'S PROPERTY LEGAL DESCRIPTION (Lessor's Land):

SE¼ of SE¼, Section 26, Township 51, Range 24, Aitkin County, Minnesota.

Parcel Identification Number (P.I.N.): **33-0-041400** Tract No. **MN-AI-073.001** Access Road No. **AR546** 

## **TEMPORARY ACCESS ROAD DESCRIPTION:**



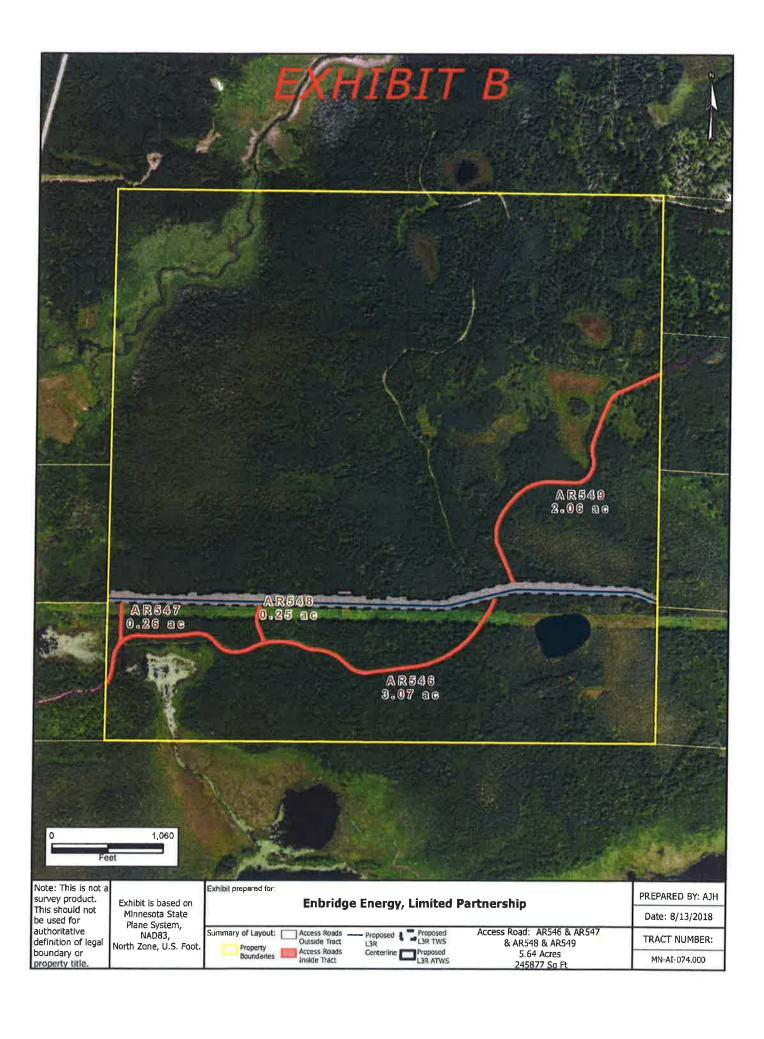
This Exhibit A is attached to and made a part of this Temporary Access Road Lease between, **Aitkin County, Minnesota** (Lessor) and Enbridge Energy, Limited Partnership (Lessee).

# LESSOR'S PROPERTY LEGAL DESCRIPTION (Lessor's Land):

NE¼ of SW¼, NW¼ of SW¼, SW¼ of SW¼, SE¼ of SW¼, SW¼ of SE¼, NE¼ of SE¼, NW¼ of SE¼, SE¼ of SE¼, the NE ¼, and NE¼ of NW¼, NW¼ of NW¼, SW¼ of NW¼, SE¼ of NW¼, all in Section 25, Township 51, Range 24, in Aitkin County, Minnesota.

Parcel Identification Number (P.I.N.): 33-0-038300 Tract No. MN-AI-074.000 Access Road No. AR546, AR547, AR548 and AR549

#### TEMPORARY ACCESS ROAD DESCRIPTION:



This Exhibit A is attached to and made a part of this Temporary Access Road Lease between, **Aitkin County, Minnesota** (Lessor) and Enbridge Energy, Limited Partnership (Lessee).

# LESSOR'S PROPERTY LEGAL DESCRIPTION (Lessor's Land):

SE¼ of SW¼, Section 30, Township 51, Range 23 AND NE¼ of SW¼, Section 30, Township 51, Range 23, Aitkin County, Minnesota.

Parcel Identification Number (P.I.N.): 06-0-048400 Tract No. MN-AI-076.000 Access Road No. AR631

## **TEMPORARY ACCESS ROAD DESCRIPTION:**



This Exhibit A is attached to and made a part of this Temporary Access Road Lease between, **Aitkin County, Minnesota** (Lessor) and Enbridge Energy, Limited Partnership (Lessee).

## LESSOR'S PROPERTY LEGAL DESCRIPTION (Lessor's Land):

NE¼ of SE¼, NW¼ of SE¼, SW¼ of SE¼, AND SE¼ of SE¼, Section 30, Township 51, Range 23, Aitkin County, Minnesota.

Parcel Identification Number (P.I.N.): 06-0-048800 Tract No. MN-AI-077.000 Access Road No. AR551

### **TEMPORARY ACCESS ROAD DESCRIPTION:**



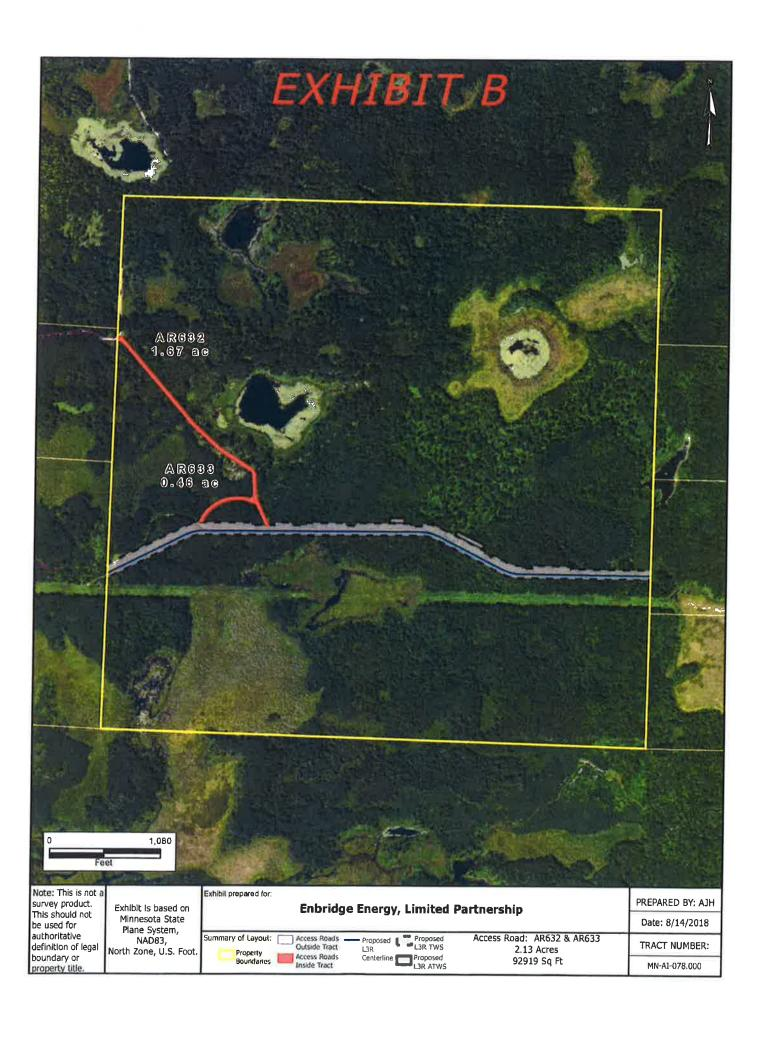
This Exhibit A is attached to and made a part of this Temporary Access Road Lease between, **Aitkin County, Minnesota** (Lessor) and Enbridge Energy, Limited Partnership (Lessee).

# LESSOR'S PROPERTY LEGAL DESCRIPTION (Lessor's Land):

North Half (N½) and South Half (S½) of Section 29, Township 51 Range 23 Aitkin County, Minnesota.

Parcel Identification Number (P.I.N.): 06-0-045700 Tract No. MN-AI-078.000 Access Road No. AR632 and AR633

## **TEMPORARY ACCESS ROAD DESCRIPTION:**



This Exhibit A is attached to and made a part of this Temporary Access Road Lease between, **Aitkin County, Minnesota** (Lessor) and Enbridge Energy, Limited Partnership (Lessee).

# LESSOR'S PROPERTY LEGAL DESCRIPTION (Lessor's Land):

S½ of NW¼, Section 28, Township 51, Range 23, Aitkin County, Minnesota.

Parcel Identification Number (P.I.N.): **06-0-044700**Tract No. **MN-AI-079.001**Access Road No. **AR554** 

### **TEMPORARY ACCESS ROAD DESCRIPTION:**



This Exhibit A is attached to and made a part of this Temporary Access Road Lease between, **Aitkin County, Minnesota** (Lessor) and Enbridge Energy, Limited Partnership (Lessee).

# LESSOR'S PROPERTY LEGAL DESCRIPTION (Lessor's Land):

NE¼ SW¼ of Section 28, Township 51 Range 23 Aitkin County, Minnesota.

Parcel Identification Number (P.I.N.): 06-0-044900 Tract No. MN-AI-080.000 Access Road No. AR553, AR554 and AR634

## **TEMPORARY ACCESS ROAD DESCRIPTION:**



This Exhibit A is attached to and made a part of this Temporary Access Road Lease between, **Aitkin County, Minnesota** (Lessor) and Enbridge Energy, Limited Partnership (Lessee).

# LESSOR'S PROPERTY LEGAL DESCRIPTION (Lessor's Land):

NE $\frac{1}{4}$  of SE $\frac{1}{4}$  and NW $\frac{1}{4}$  of SE $\frac{1}{4}$  of Section 28, Township 51 Range 23 Aitkin County, Minnesota.

Parcel Identification Number (P.I.N.): 06-0-045300 Tract No. MN-AI-081.000 Access Road No. AR634, AR635 and AR 636

### TEMPORARY ACCESS ROAD DESCRIPTION:



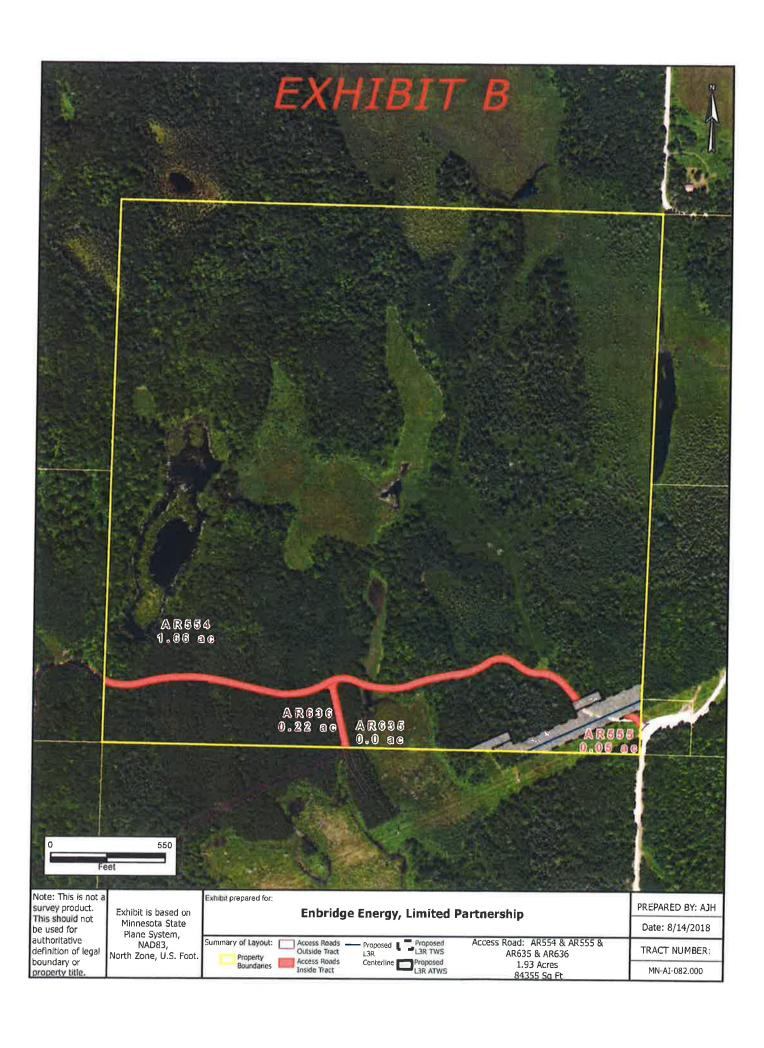
This Exhibit A is attached to and made a part of this Temporary Access Road Lease between, **Aitkin County, Minnesota** (Lessor) and Enbridge Energy, Limited Partnership (Lessee).

# LESSOR'S PROPERTY LEGAL DESCRIPTION (Lessor's Land):

W% of NE¼, NE¼ of NE¼, and SE¼ of NE¼ of Section 28, Township 51 Range 23 Aitkin County, Minnesota.

Parcel Identification Number (P.I.N.): 06-0-044100 Tract No. MN-AI-082.000 Access Road No. AR554, AR555 and AR636

## **TEMPORARY ACCESS ROAD DESCRIPTION:**



This Exhibit A is attached to and made a part of this Temporary Access Road Lease between, **Aitkin County, Minnesota** (Lessor) and Enbridge Energy, Limited Partnership (Lessee).

# LESSOR'S PROPERTY LEGAL DESCRIPTION (Lessor's Land):

Commencing at the southwest corner of the Southwest Quarter of the Northwest Quarter of Section 27 Township 51 North of Range 23 West, thence north on the section line 16 rods; thence east 15 rods; thence south 16 rods; thence west 15 rods to place of beginning and containing one and one half acres, Aitkin County, Minnesota.

Parcel Identification Number (P.I.N.): 06-0-043200 Tract No. MN-AI-083.000 Access Road No. AR555

### TEMPORARY ACCESS ROAD DESCRIPTION:




This Exhibit A is attached to and made a part of this Temporary Access Road Lease between, **Aitkin County, Minnesota** (Lessor) and Enbridge Energy, Limited Partnership (Lessee).

## LESSOR'S PROPERTY LEGAL DESCRIPTION (Lessor's Land):

SW¼ of NW¼, Section 27, Township 51, Range 23, EXCEPTING THEREFROM: Commencing at the South West corner of the Southwest Quarter of the North West Quarter of Section No. (27) Twenty Seven, thence North on the Section Line 16 rods; thence East 15 rods; thence South 16 rods; thence West 15 rods to place of beginning and containing one and one half acres. All the above described real estate in Township No. fifty one (51) Range Twenty three (23), Aitkin County, Minnesota.

Parcel Identification Number (P.I.N.): 06-0-043000 Tract No. MN-AI-084.000 Access Road No. AR637

### **TEMPORARY ACCESS ROAD DESCRIPTION:**



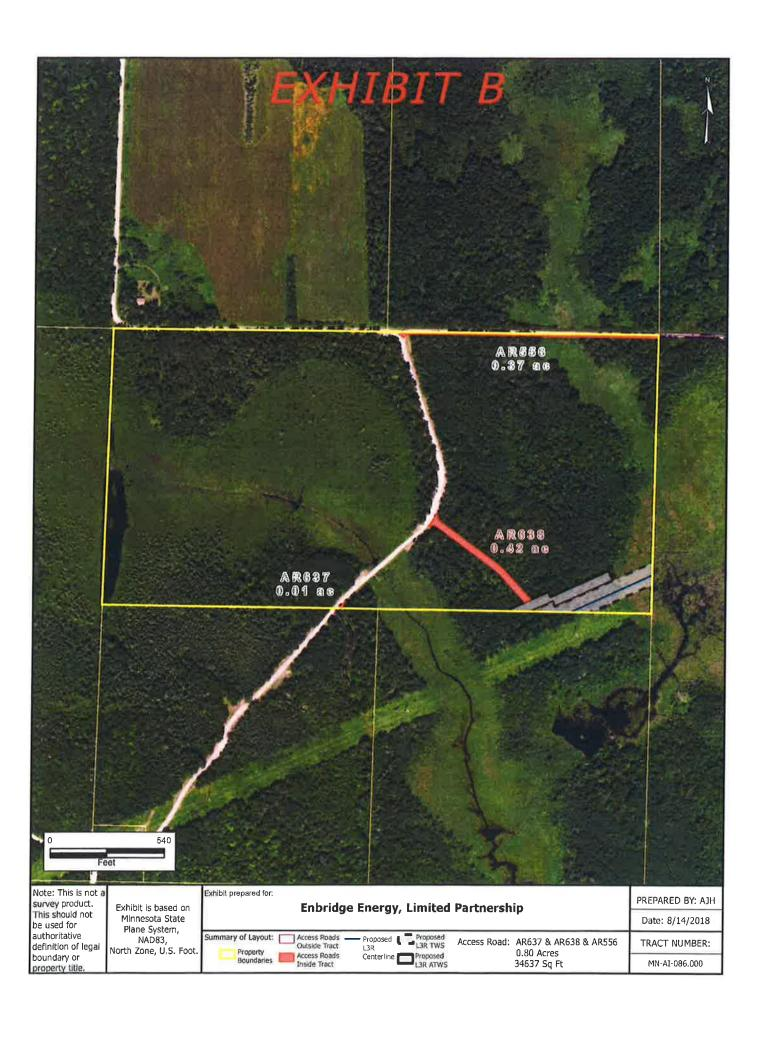
This Exhibit A is attached to and made a part of this Temporary Access Road Lease between, **Aitkin County, Minnesota** (Lessor) and Enbridge Energy, Limited Partnership (Lessee).

## LESSOR'S PROPERTY LEGAL DESCRIPTION (Lessor's Land):

N½ of NW¼, Section 27, Township 51, Range 23, Aitkin County, Minnesota.

Parcel Identification Number (P.I.N.): 06-0-042800 Tract No. MN-AI-086.000 Access Road No. AR637, AR638 and AR556

## **TEMPORARY ACCESS ROAD DESCRIPTION:**



This Exhibit A is attached to and made a part of this Temporary Access Road Lease between, **Aitkin County, Minnesota** (Lessor) and Enbridge Energy, Limited Partnership (Lessee).

# LESSOR'S PROPERTY LEGAL DESCRIPTION (Lessor's Land):

NE¼, Section 27, Township 51, Range 23, Aitkin County, Minnesota.

Parcel Identification Number (P.I.N.): 06-0-042400 Tract No. MN-AI-087.000 Access Road No. AR556 and AR557

### **TEMPORARY ACCESS ROAD DESCRIPTION:**



This Exhibit A is attached to and made a part of this Temporary Access Road Lease between, **Aitkin County, Minnesota** (Lessor) and Enbridge Energy, Limited Partnership (Lessee).

# LESSOR'S PROPERTY LEGAL DESCRIPTION (Lessor's Land):

NW% of SW%, NE% of SW%, S% of SW%, NE%, NW%, and SE%, Section 23, Township 51, Range 23, Aitkin County, Minnesota.

Parcel Identification Number (P.I.N.): 06-0-036200 Tract No. MN-AI-089.000 Access Road No. AR556, AR559, AR560, AR561 and AR639

### TEMPORARY ACCESS ROAD DESCRIPTION:



This Exhibit A is attached to and made a part of this Temporary Access Road Lease between, **Aitkin County, Minnesota** (Lessor) and Enbridge Energy, Limited Partnership (Lessee).

# LESSOR'S PROPERTY LEGAL DESCRIPTION (Lessor's Land):

NE¼ of SE¼ and SE¼ of SE¼, W½ of SE¼, NW¼ of NW¼, NE¼ of NW¼, S½ of NW¼, NE¼, and SW¼, Section 24, Township 51, Range 23, Aitkin County, Minnesota.

Parcel Identification Number (P.I.N.): 06-0-037800 Tract No. MN-AI-090.000 Access Road No. AR556 and AR 562

## **TEMPORARY ACCESS ROAD DESCRIPTION:**



This Exhibit A is attached to and made a part of this Temporary Access Road Lease between, **Aitkin County, Minnesota** (Lessor) and Enbridge Energy, Limited Partnership (Lessee).

### LESSOR'S PROPERTY LEGAL DESCRIPTION (Lessor's Land):

S½ of SW¼, Section 13, Township 51, Range 23 AND NE¼ of SW¼, Section 13, Township 51, Range 23, NW¼ of SW¼, Section 13, Township 51, Range 23, Aitkin County, Minnesota.

Parcel Identification Number (P.I.N.): 06-0-021300 Tract No. MN-AI-090.001 Access Road No. AR556

### **TEMPORARY ACCESS ROAD DESCRIPTION:**



This Exhibit A is attached to and made a part of this Temporary Access Road Lease between, **Aitkin County, Minnesota** (Lessor) and Enbridge Energy, Limited Partnership (Lessee).

# LESSOR'S PROPERTY LEGAL DESCRIPTION (Lessor's Land):

East Half (E ½) of Section 13, Township 51, Range 23, Aitkin County, Minnesota.

Parcel Identification Number (P.I.N.): 06-0-020500 Tract No. MN-AI-090.002 Access Road No. AR556, AR563 and AR564

### TEMPORARY ACCESS ROAD DESCRIPTION:

