Aitkin County		ard of County Comn Agenda Reque			5N Agenda Item
	2201	ed Meeting Date: January 7, 202	20		Agenda item
	Title of Ite	em: Corridor Access Permit for ATV	's on Co Ro	ads	
	AR AGENDA	Action Requested:		Direction Requ	uested
	NT AGENDA	Approve/Deny Motion		Discussion Ite	m
<u> </u>		Adopt Resolution (attach dr] Hold Public He	
Submitted by:			Departm	ent:	
Ross Wagner			Economic	Development Coo	
Presenter (Nan Ross Wagner, Ecc		t & Forest Industry Coordinator		Estimated Tim Consent	e Needed:
	oard will be giving fi ntil it goes through th	nal approval or denial, I am asking the ne ATV Committee.	e board's on	ly action is to acce	ept the reques
Recommended	Action/Motion:	n Others/Comments:			

Legally binding agreements must have County Attorney approval prior to submission.

From: PERRY MAY <<u>ptmdmay@comcast.net</u>> Sent: Wednesday, December 11, 2019 11:53 AM To: Chris Johnson <<u>chris.johnson@co.aitkin.mn.us</u>> Cc: <u>h.kingsley@atvam.org</u>; Bob Schaefer <<u>rdsfrench1845@gmail.com</u>>; Ross D. Wagner <<u>ross.wagner@co.aitkin.mn.us</u>> Subject: Request to open sections of Aitkin County Roads for ATV Use

[NOTICE: This message originated outside of the Aitkin County Mail System -- DO NOT CLICK on links or open attachments unless you are sure the content is safe.]

Hello Chris,

I would like your help and guidance to ask Aitkin County to open up short sections of two Aitkin County roads to allow ATV's (Class I and II) to access the Blind Lake Trails coming from Crow Wing County during the riding season (May 15th to November 1st) As you know, we are constructing a direct ATV trail from Emily to the Blind Lake Connector, however, this request is for additional access into the Blind Lake and Aitkin County trails.

1. Going East of Emily on Crow Wing County 1 : I would like to request the opening of Aitkin County 3, (Grove Street) approximately 1.1 miles from the Crow Wing County Line, east, to the Blind Lake Connector Trail that crosses Aitkin Cty. Rd. 3 at Aitkin County Forest Rd. 52-7. Crow Wing County Roads are open to ATV Class I and II use per ordinance. This would allow a rider to travel east the remaining 1.1 mile on Aitkin Cty Rd 3 to access the Blind Lake Connector. This would also allow rider to travel west into Emily MN area.

2. Going East of Emily on Crow Wing County 36 : I would like to request the opening of Aitkin County 24, (435th street) approximately .8 miles from the Crow Wing County Line to 430th place. Crow Wing County Roads are open to ATV Class I and II use per ordinance. This would allow a rider to travel east the remaining .8 mile on Aitkin Cty Rd 24 to access the Blind Lake Trail from the south parking lot, and/or access to Hidden Meadow Campground and Restaurant located on Blind Lake. This would also allow a rider to travel west into Emily MN area.

I have copied Harlan Kingsley and Bob Schaefer who also could weigh-in on this decision.

Thank you for your consideration,

Perry May

Director At Large

ATV Association of Minnesota

p.may@atvam.org ph:612.919.5806



www.atvam.org

Appendix B

Corridor Access Permit Application

Applicant Name(s) – The City and/or Township(s) in which the segment is located must be listed as applicants. Permit application to be accompanied by authorizing resolution(s) from each applicant.

Aitkow Count	y Bourd	Gol
hnorganized	Township	T49-R27W
(mon / fon LA	ke)	

Roadway Segment Provide County Highway number and/or name with specific begin and ending point.

County Highway No. 3 From: Crow Wing County Line TO: Aitkin Forest Rd 52-7 (Brind Lake Connector)

Applicant Signature(s) – By signing this application, the applicant(s) acknowledge that they have read the Corridor Access Permit Requirements and Regulations in the Aitkin County All-Terrain Vehicle Ordinance. If approved, the applicants acknowledge that they will be responsible for cost of signage for the corridor access route.

Signature: Perry Mary	President Over the H.NS Gama	Date: 12-18-2019
Signature:	i intro ciub	Date:
Signature:	Date:	
Aitkin County All-Terrain Vehicle	Committee Recommendation	
Approve	Deny	Date:
Aitkin County Board of Commissio	oners Action	
Approve	Deny	Date:
Additional Permit Provisions:		
County Administrator Signature:		Date:

ATV Route 1

Untitled layer

Untitled layer

9 Point 1

9 Point 2

Directions from 43963 Co Hwy 3, Palisade, MN 56469, USA to 42664 Co Hwy 3, Palisade, MN 56469, USA

٥

43963 Co Hwy 3, Palisade, MN 56469, USA

0

42664 Co Hwy 3, Palisade, MN 56469, USA

Crow Wing County Line to Aitkin County Forest Rd. 52-7 via Aitkin Cty. 3





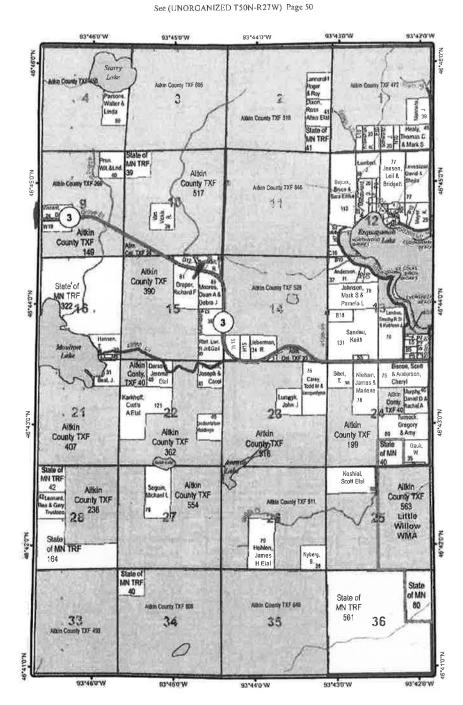
Grove St



UNORGANIZED T49N-R27W



©2016, Regents of the University of Minnesota, All Rights Reserved,



See (UNORGANIZED T48N-R27W) Page 38

LOVERBUDS

Our youngest 4-H'ers aren't quite ready to participate in many of the project areas and/or activities that their older brothers and sisters can but there's still plenty for them to do in 4-H — starting with fun.

Annendix R

Corridor Access Permit Application

Applicant Name(s) – The City and/or Township(s) in which the segment is located must be listed as applicants. Permit application to be accompanied by authorizing resolution(s) from each applicant.

Arthin County Board 60.	ſ
Unorganized Township	T48N-R27W
(Blind LAKE)	

Roadway Segment – Provide County Highway number and/or name with specific begin and ending point.

County	Highway No.	24			
From:_	Crow	Winda	Lane 2	Lide	
To:	430+6	PLACP			

Applicant Signature(s) – By signing this application, the applicant(s) acknowledge that they have read the Corridor Access Permit Requirements and Regulations in the Aitkin County All-Terrain Vehicle Ordinance. If approved, the applicants acknowledge that they will be responsible for cost of signage for the corridor access route.

Signature: King Mar	President Over the H.115 Gang ATV CIND	Date: 13-18-2019		
Signature:	ATY Club	Date:		
Signature:		Date:		
Aitkin County All-Terrain Vehicle Committee Recommendation				
Approve	Deny	Date:		
Aitkin County Board of Commissioners Action				
Approve	Deny	Date:		
Additional Permit Provisions:				
County Administrator Signature:_		Date:		

ATV Route 2 Aitkin County

36

Untitled layer

9 Point 1

9 Point 2

Directions from 43926 435th St, Aitkin, MN 56431, USA to 43498 430th Ave, Aitkin, MN 56431, USA

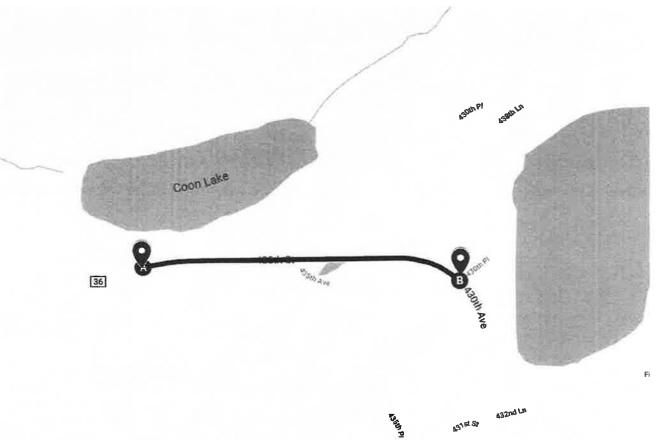
0

43926 435th St, Aitkin, MN 56431, USA

0

43498 430th Ave, Aitkin, MN 56431, USA

Crow Wing County Line to 430th avenue vie Aitkin Cty. Rd 24





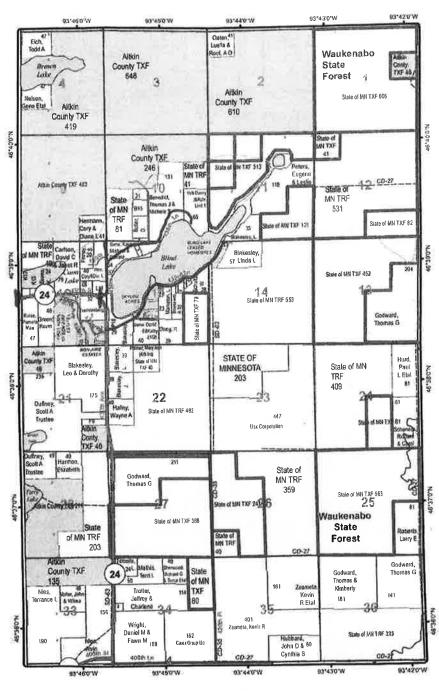


UNORGANIZED T48N-R27W



©2016, Regents of the University of Minnesota, All Rights Reserved,

See (UNORGANIZED T49N-R27W) Page 44



See (MORRISON T48N-R26W) Page 39

7

P

See (AITKIN T47N-R27W) Page 32

WINTER RECREATION

Aitkin county winter recreation covered ... three cross-country ski trails and hundreds and hundreds of miles of groomed snowmobile trails. Go to http://www.co.aitkin.mn.us/departments/Land/Recreation/ winter.html for trail maps and current conditions.





Lows Lake

s Lake

Aitkin Count