
Aitkin County Land Department – Oral Timber Auction

May 13, 2024 - 10:00 a.m.

Long Lake Conservation Center - **Dining Hall**



Aitkin County Land Department 502 Minnesota Ave N Aitkin MN 56431

acld@co.aitkin.mn.us

218-927-7364

www.co.aitkin.mn.us/departments/Land/timber-auction-main.html

NOTICE OF AITKIN COUNTY TIMBER SALE

REGULAR ORAL BID AUCTION

10:00 a.m. on Monday, May 13, 2024

Pursuant to Chapter 355, Laws of 1941, as amended, the following timber on tax-forfeited land within Aitkin County will be offered for sale <u>WITHOUT</u> the sale of land at Long Lake Conservation Center 28952 438th Lane, Palisade, MN. 56469.

Timber will be sold to the highest bidder at not less than the appraised value and in conformity with the cutting regulations given on the permit. Bidding shall be by <u>ORAL BID</u> only. The right to accept/reject any or all bids is reserved by the county. The minimum bid accepted will be 1% over the previous bid. The bidder with the highest bid raise will be awarded the sale of the timber. No bidder shall act in any capacity on behalf of a non-qualifying person, partnership, or company for the purpose of procuring rights to purchase timber from Aitkin County. The price of each species will be computed on a weighted average, based on the volume and price of each species and the total bid price.

No bid shall be accepted from any bidder having a delinquent or uncollectible timber sale account with any county, state, or federal agency or from any bidder involved in a pending timber trespass case with any county, state or federal agency.

On the day of the sale, immediately after the auction is completed, the successful bidder for each tract must submit a bid guarantee of 15% of the appraised price to be deposited with the Land Commissioner. Thirty days from the date of the sale is allowed for the delivery of the balance of the down payment (15% of the bid price). If the down payment of 15% of the bid price is not paid within the 30 days, cancellation of the permit may result.

Payment of the full price of the sale plus a performance bond of 10% of the total bid price, must be made prior to cutting. A presale meeting with the forester is also required prior to cutting.

The performance bond will be kept by the county and will be returned upon satisfactory completion of the sale as judged by the County Forester at sale completion. The Land Department should be notified of the completion of the sale within 30 days after cutting.

ALL PRODUCTS TO BE SCALED UNLESS OTHERWISE SPECIFIED.

Access to the permit areas shall be the responsibility of the successful bidder. Bidder also agrees to the attached cutting regulations. Contact the Land Department about the possibility of assistance on access road development (culverts, fill, fiber matting, etc.) on individual tracts.

PLEASE NOTE: County Timber Permit # must be written on all loads of wood products hauled from County Lands as required on county timber permits. Failure to mark the loads could result in loads being treated as trespass.

TIMBER OFFERED AT THIS SALE IS FROM FOREST LAND INDEPENDENTLY CERTIFIED BY NEPCon IN ACCORDANCE WITH THE RULES OF THE FOREST STEWARDSHIP COUNCIL™ (NC-FM-COC-000028). Any wood, that is being sold as FSC© certified wood (including sold on area estimate), must follow the chain of custody process – consumer scale agreements must be signed for the mill and tickets used for the wood.

Dennis Thompson Land Commissioner Aitkin County does not discriminate on the basis of race, color, national origin, sex, religion, age or disability in employment and the provision of services. Prospective bidders who require special accommodations to participate in this sale should inform the Land Department as soon as possible and more than three working days before the sale. You may write to Aitkin County Land Department at 502 Minnesota Ave N Aitkin, MN 56431 or call 218-927-7364.

ALL TICKET BOOKS MUST BE RETURNED AND ALL TICKETS ACCOUNTED FOR BEFORE A SALE CAN BE CLOSED AND ANY BOND OR OVERAPPRAISED AMOUNTS ARE REFUNDED

Special Notes Regarding Letters of Credit (LOC):

Aitkin County accepts irrevocable letters of credit for tracts on this sale.

The 15% of the appraised sale price down payment will need to be paid for in cash on the day of the sale. Any additional down payment due (due to bid up) is due within the first 30 days as per usual. Performance bonds, sold as appraised and extensions must be paid for in cash.

The balance of the purchase price may be paid for with a letter of credit. The letter of credit must be for 100% of the purchase price. The 10% bond must be paid for in cash.

- The terms of the letter of credit must be as such:
- 100% of purchase price.
- The letter of credit must be for an undefined period of time.
- If a scale is entered against the sale and not paid for in 30 days, on the 31st day a draw <u>may be made</u> against the letter of credit.
- The letter of credit will not be released by Aitkin County until the forester has declared the sale finished, all tickets are accounted for, and the sale is closed.
- The letter of credit will not be accepted by any person or organization having a trespass, outstanding timber sale balance, or an unresolved issue with any land department, State DNR, or Federal organization.
- The letter of credit can only be obtained from a financial institution that is Federally sanctioned.
- If a permit holder abuses the letter of credit and a sale is not paid for in full or a draw is required against the LOC, no other letters of credit will be accepted as payment for a timber sale from this permit holder for a period of 5 years.

Chipping on timber sales:

All timber tracts on this sale will be eligible for chipping unless the tract indicates otherwise. If a chipping operation purchases a tract and any products are chipped, all products on that sale are sold on scale and will be sold on a weighted average. Tops will be deducted off each scale at 10% of appraised volume at \$3.50 a cord. The balance will be sold on the weighted average. As of January 1, 2010, all sales chipping will be computed at this rate.

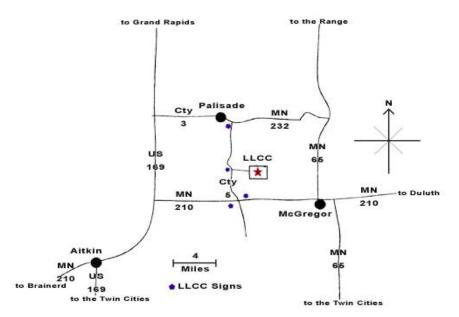
No full tree skidding means that the tops must be cut off the tree where it falls and then the trunk may be skidded out of the woods to the landing.

Basswood on Sales:

As of November 2012, the Aitkin County Land Department is enforcing a utilization standard of 6" for basswood. All other species will continue to have a 4" standard unless stated in writing.

Long Lake Conservation Center 28952 438th Lane Palisade, MN. 56469

From west metro Twin Cities: Take I-94 west to Rogers/MN 101. Go north/right on MN 101/US 169 to Aitkin. At stoplight in Aitkin, turn east/right onto 169/210 and go eight miles. Follow 210 east/right toward Duluth for seven miles. Turn north/left on County Rd. 5. After three miles, turn east/right on gravel County Rd. 88. It is approximately one mile to the LLCC gate. Follow signs to parking and unloading areas.



From east metro Twin Cities: Go north

on I-35 to Finlayson/Exit 195. Turn west/left and go one mile to County Rd. 61 and MN 18. At stop sign turn right/north and go two miles. Follow MN 18 west/left and continue 19 miles to MN 65. Turn north/right on MN 65 and proceed 30 miles to McGregor. Intersect with MN 210 and follow 210 west/left for seven miles. Turn north/right on County Rd. 5. After three miles, turn east/right on gravel County Rd. 88. It is approximately one mile to the LLCC gate. Follow signs to parking and unloading areas.

From Duluth: Take I-35 south to Carlton. Exit to MN 210 going west/right. Follow MN 210 for about 60 miles, seven miles past McGregor. Turn north/right on County Rd. 5. After three miles, turn east/right on gravel County Rd. 88. It is approximately one mile to the LLCC gate. Follow signs to parking and unloading areas.

From Brainerd: Follow MN 210 to the east, 28 miles to Aitkin. At the stoplight in Aitkin, proceed straight ahead on MN 210/US 169. Go eight miles out of town. Follow 210 east/right toward Duluth for seven miles. Turn north/left on County Rd. 5. After three miles, turn east/right on gravel County Rd. 88. It is approximately one mile to the LLCC gate. Follow signs to parking and unloading areas.

REGULAR AUCTION SALE

Tract#:1 City/Twp: Wagner Public Access

14552 E SW, NW SW, Sect. 30, Twp. 43, Rng. 22

Species Information:

| ASPEN P/B | 700 | Cords | @ | \$20.00 | \$14,000.00 |
|--------------|-----|-------|---|---------|-------------|
| MAPLE P/B | 60 | Cords | @ | \$8.00 | \$480.00 |
| BASSWOOD P/B | 50 | Cords | @ | \$8.00 | \$400.00 |
| ASH P/B | 50 | Cords | @ | \$8.00 | \$400.00 |
| P BIRCH P/B | 30 | Cords | @ | \$8.00 | \$240.00 |

= Non-Bid Species; * = Sold Area Estimate & Non-Bid Species \$15,520.00

Sale Administrator: Dustin Goble

Total Acres: 36 Stumpage Down Payment: \$2,328.00

Expires: 3/15/2028 Performance Bond Payment: \$0.00

Operability: Harvesting from: 12-1 - 3-15 *Total Due:* \$2,328.00

Comments: /// Shaded area to be cut. No harvesting from 3-15 to 12-1 unless approved by forester. Utilize to a 4" top. Snag and den trees left when possible. Reserve oak and conifers. Sold on scale. Dry summer chance.

Tract#:2 City/Twp: Wagner Public Access

14553 SE SW, SE SW, SW SE, Sect. 31, Twp. 43, Rng. 22

Species Information:

| P BIRCH P/B | 55 | Cords | @ | \$8.50 | \$467.50 | Area Estimate |
|--------------|----|-------|---|---------|----------|---------------|
| MAPLE P/B | 55 | Cords | @ | \$8.00 | \$440.00 | Area Estimate |
| ASPEN P/B | 30 | Cords | @ | \$20.00 | \$600.00 | |
| OAK P/B | 30 | Cords | @ | \$11.50 | \$345.00 | Area Estimate |
| BASSWOOD P/B | 30 | Cords | @ | \$9.00 | \$270.00 | Area Estimate |
| ASH P/B | 5 | Cords | @ | \$4.00 | \$20.00 | Area Estimate |
| | | | | | | |

= Non-Bid Species; * = Sold Area Estimate & Non-Bid Species \$2,142.50

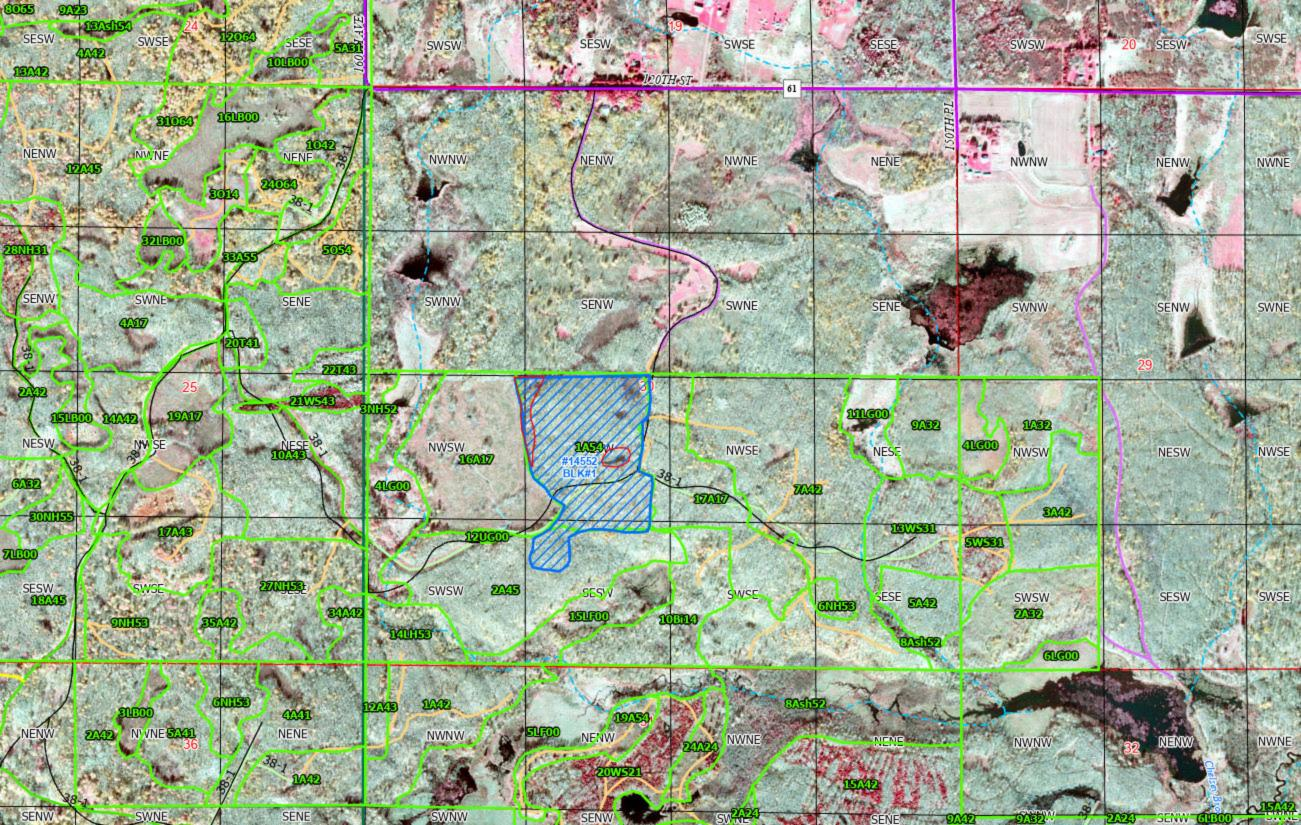
Sale Administrator: Dustin Goble

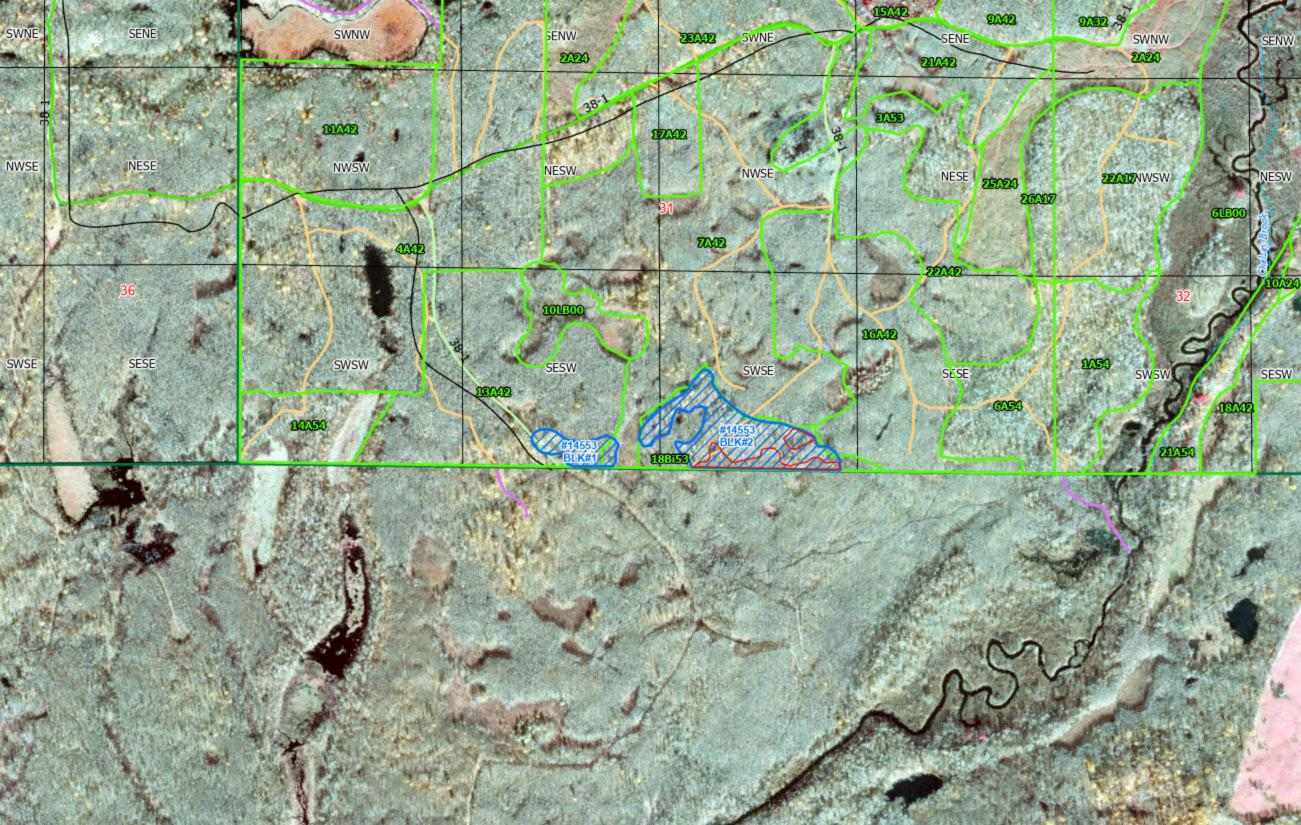
Total Acres: 11 Stumpage Down Payment: \$321.37

Expires: 3/15/2028 Performance Bond Payment: \$0.00

Operability: Harvesting from: 12-1 - 3-15 *Total Due:* \$321.37

Comments: /// Shaded area to be cut. Both blocks 1 and 2 are clearcuts. Utilize to a 4" top. No harvesting from 3-15 to 12-1 unless approved by forester. Snag and den trees left when possible. Aspen sold on scale. Hardwoods sold on area estimate. Dry summer chance.





Tract#:3 City/Twp: Idun Public Access

14570 NE NW, NW NE, NW, Sect. 35, Twp. 43, Rng. 24

Species Information:

R PINE P/B 130 Cords @ \$35.00 \$4,550.00

= Non-Bid Species; * = Sold Area Estimate & Non-Bid Species \$4,550.00

Sale Administrator: Dustin Goble

Total Acres: 24 Stumpage Down Payment: \$682.50

Expires: 3/15/2028 Performance Bond Payment: \$0.00

Operability: Harvesting from: 7-1 - 3-15 Total Due: \$682.50

Comments: ///Shaded area to be cut. Select harvest. Cut only trees marked in orange. No damage to residuals. No harvesting from 3-15 to 7-1 unless approved by forester. Utilize to a 4" top. ATV and snowmobile trail regulations apply. Avoid weekend hauling during ATV season. Sold on scale.

| Tract#:4 | City/Twp: Pliny | | Public Access | | | | | | | |
|----------------|-----------------|-----------------|---------------|------------|---------|------------|---------------|--|--|--|
| 14569 | | NW NW, Sect. 24 | 1, Twp. 44 | 1, Rng. 23 | | | | | | |
| Species Inform | ation: | | | | | | | | | |
| ASPEN P/B | | 100 | Cords | @ | \$20.00 | \$2,000.00 | | | | |
| MAPLE P/B | | 40 | Cords | @ | \$8.25 | \$330.00 | Area Estimate | | | |
| OAK P/B | | 40 | Cords | @ | \$8.25 | \$330.00 | Area Estimate | | | |
| ASH P/B | | 25 | Cords | @ | \$8.25 | \$206.25 | Area Estimate | | | |
| BASSWOOD | P/B | 15 | Cords | @ | \$8.25 | \$123.75 | Area Estimate | | | |
| P BIRCH P/B | } | 13 | Cords | @ | \$8.25 | \$107.25 | Area Estimate | | | |

= Non-Bid Species; * = Sold Area Estimate & Non-Bid Species \$3,097.25

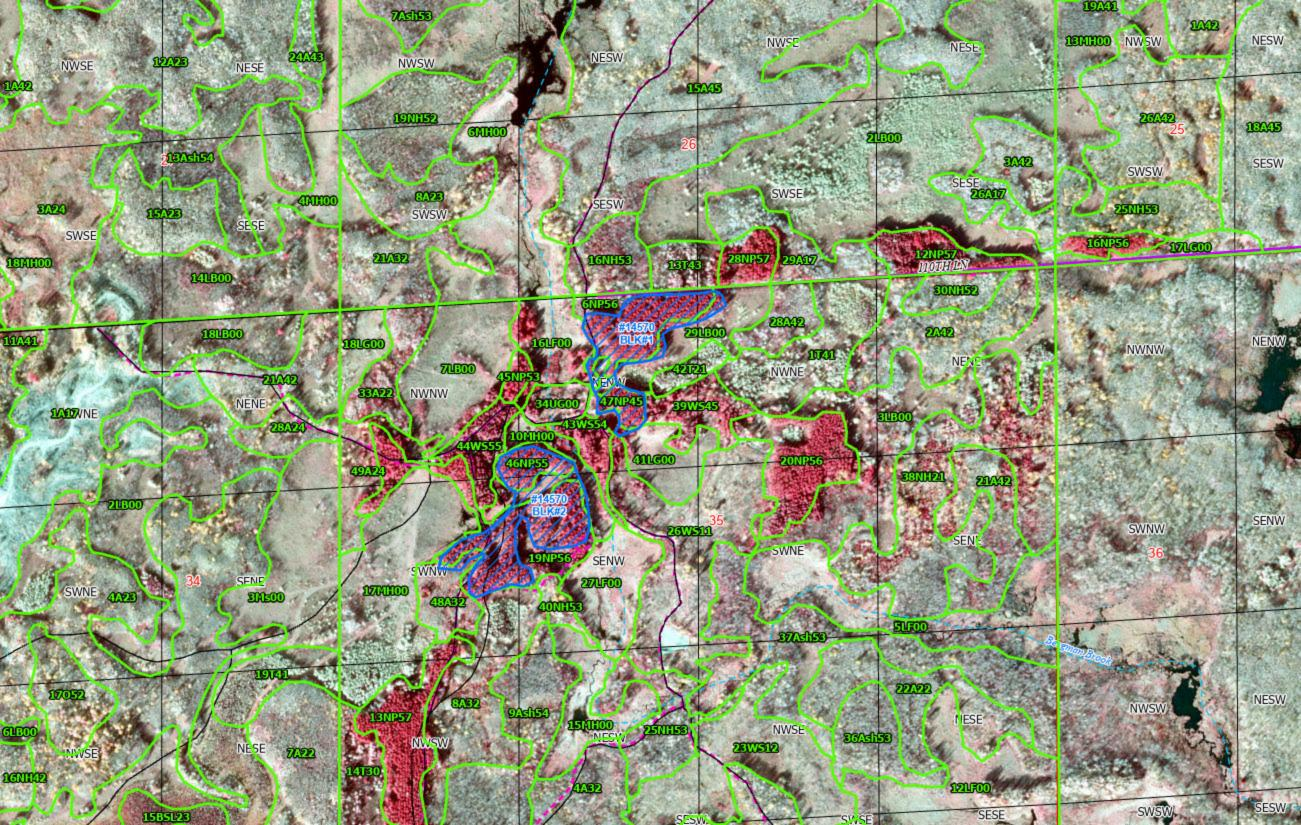
Sale Administrator: Dustin Goble

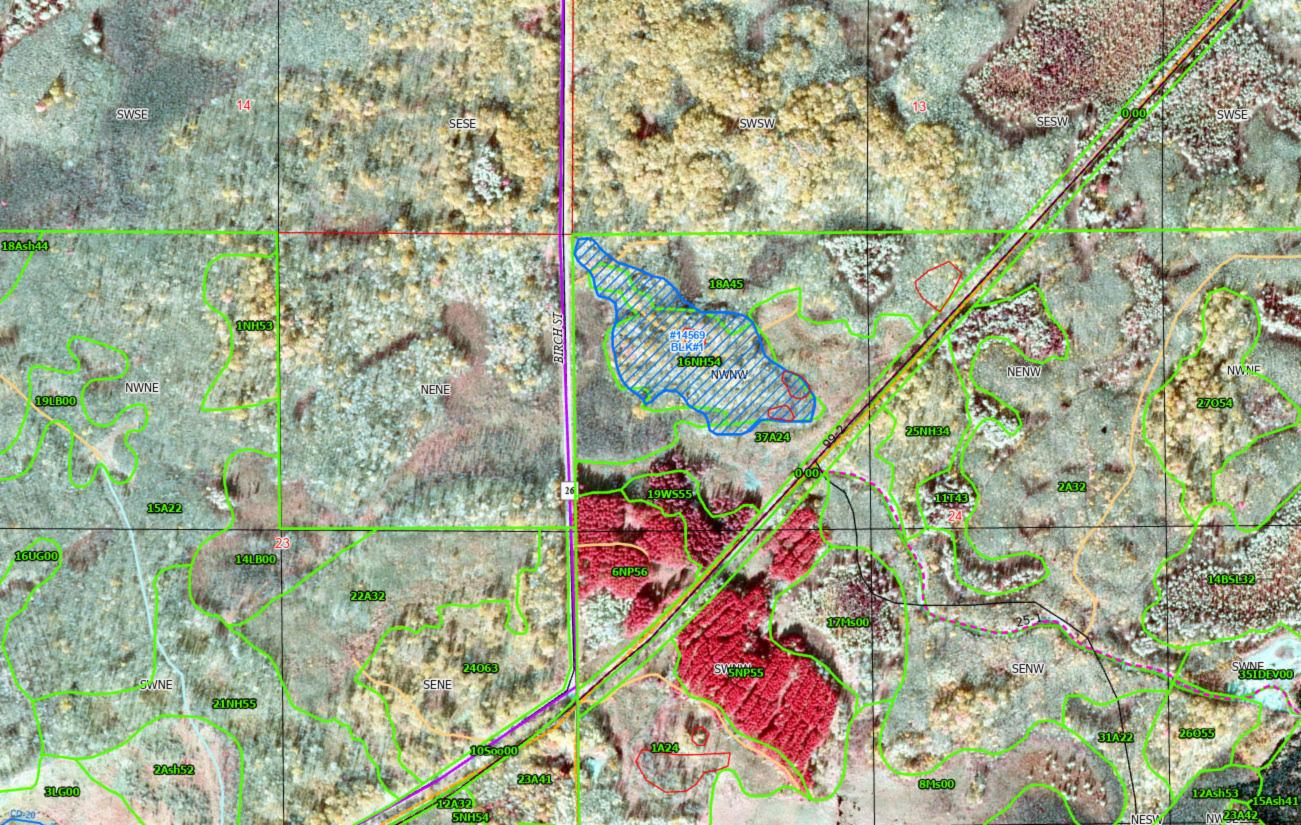
Total Acres: 10 Stumpage Down Payment: \$464.59

Expires: 3/15/2028 Performance Bond Payment: \$0.00

Operability: Harvesting from: 12-1 - 3-15 *Total Due:* \$464.59

Comments: ///Shaded area to be cut. No harvesting from 3-15 to 12-1 unless approved by forester. Utilize to a 4" top. Snag and den trees left where possible. Aspen sold on scale. Hardwoods sold on area estimate. Temporary road approach or any work along shoulder of county road must be approved by Highway Department. Dry summer chance.





Tract#:5 City/Twp: Millward North Public Access

14531 SW, Sect. 11, Twp. 45, Rng. 22

Species Information:

ASPEN P/B 525 Cords @ \$20.00 \$10,500.00 MAPLE P/B 125 Cords @ \$8.50 \$1,062.50 MXD HWD P/B 120 Cords @ \$8.50 \$1,020.00

= Non-Bid Species; * = Sold Area Estimate & Non-Bid Species \$12,582.50

Sale Administrator: Dustin Goble

Total Acres: 28 Stumpage Down Payment: \$1,887.37

Expires: 3/15/2028 Performance Bond Payment: \$0.00

Operability: Harvesting from: 12-1 - 3-15 Total Due: \$1,887.37

Comments: /// Shaded area to be cut. No harvesting from 3-15 to 12-1 unless approved by forester. Utilize to a 4" top. Snag and den trees left when possible. Sold on scale. Temporary road approach or any work along shoulder of county road must be approved by Highway Department. Dry summer chance. Mxd Hwds - 75 cords birch, 27 oak, 18 ash

Tract#:6 City/Twp: Unorganized - Jewett Public Access

14555 S SW, SW SE, Sect. 21, Twp. 45, Rng. 24.

N NW, NW NE, Sect. 28, Twp. 45, Rng. 24

Species Information:

| MAPLE P/B | 165 | Cords | @ | \$8.00 | \$1,320.00 | Area Estimate |
|--------------|-----|-------|---|---------|------------|---------------|
| OAK P/B | 80 | Cords | @ | \$14.50 | \$1,160.00 | Area Estimate |
| BASSWOOD P/B | 70 | Cords | @ | \$12.50 | \$875.00 | Area Estimate |
| P BIRCH P/B | 65 | Cords | @ | \$11.00 | \$715.00 | Area Estimate |
| MXD HWD P/B | 15 | Cords | @ | \$5.00 | \$75.00 | Area Estimate |

= Non-Bid Species; * = Sold Area Estimate & Non-Bid Species \$4,145.00

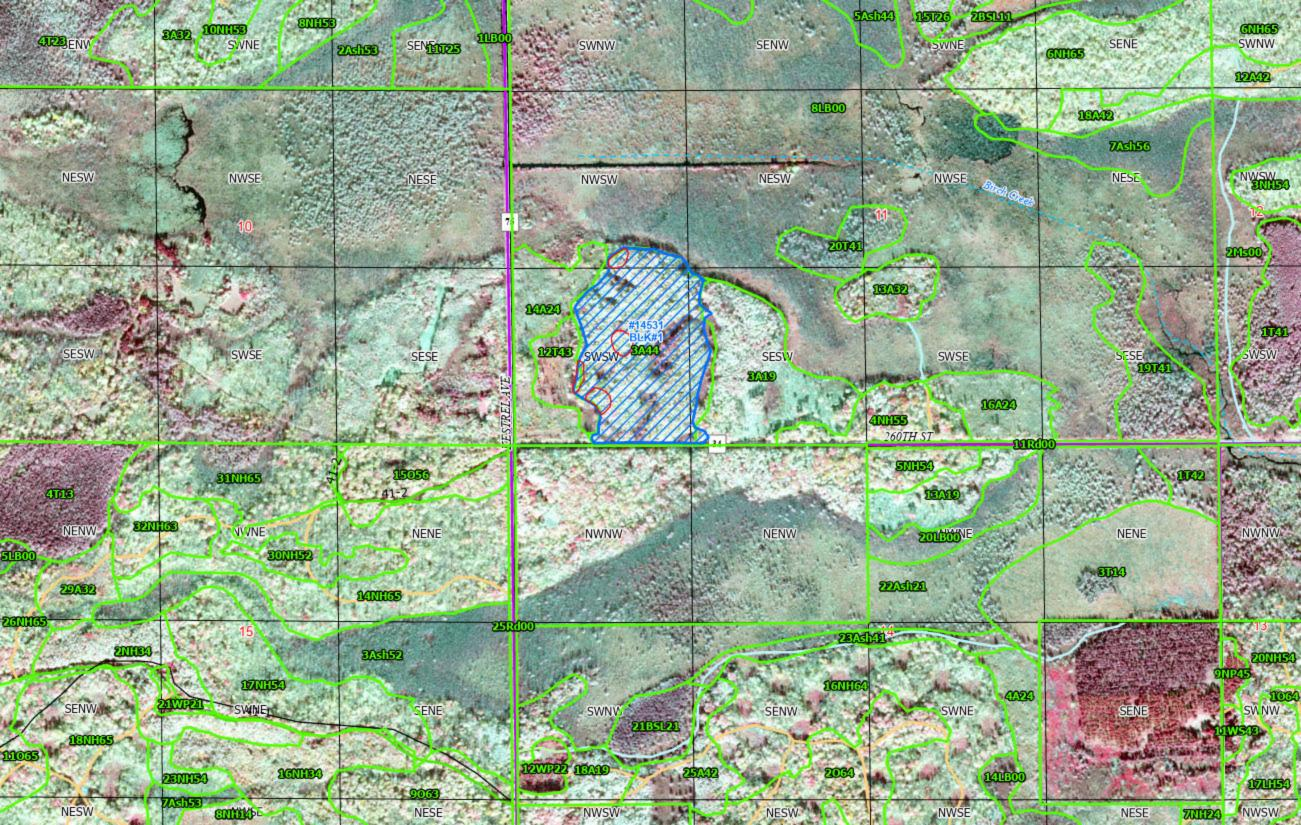
Sale Administrator: Dustin Goble

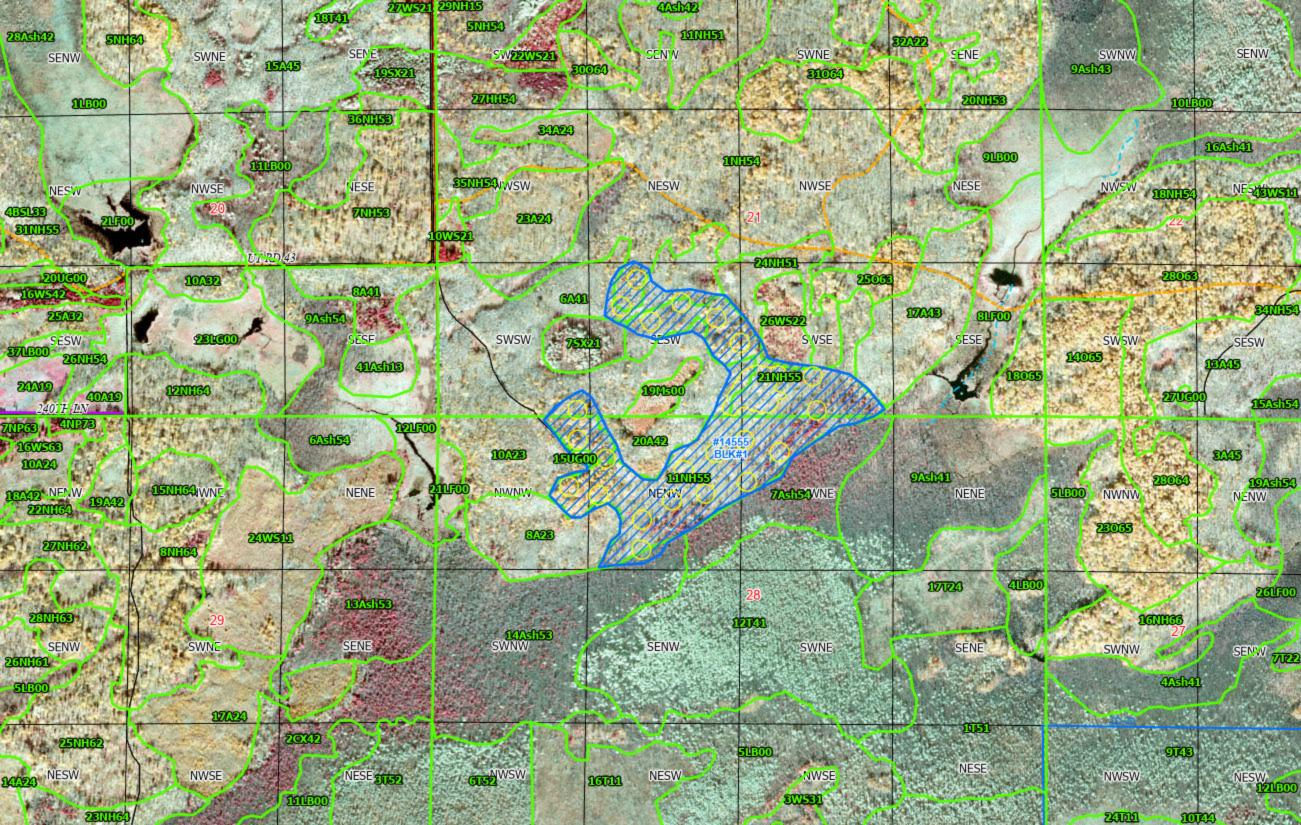
Total Acres: 65 Stumpage Down Payment: \$621.75

Expires: 3/15/2028 Performance Bond Payment: \$0.00

Operability: Harvesting from: 12-1 - 3-15 Total Due: \$621.75

Comments: /// Shaded area to be cut. There are 22 half-acre clearcuts and one four-acre clearcut, all with boundaries painted in blue. No harvesting from 3-15 to 12-1 unless approved by forester. Snag and den trees left when possible. Reserve all conifers. Sold on area estimate. Potential for stockpiling and summer hauling. Mxd Hwds - 12 cords ash, 3 cords y birch





Tract#:7 City/Twp: Lee Public Access

14534 NW SE, S SW, SW SE, Sect. 32, Twp. 46, Rng. 24

Species Information:

ASPEN P/B 525 Cords @ \$20.00 \$10,500.00 MAPLE PULP Cords \$8.00 80 @ \$640.00 \$4.00 ASH P/B 55 Cords @ \$220.00 **BASSWOOD PULP** \$8.00 2 Cords (a) \$16.00

= Non-Bid Species; * = Sold Area Estimate & Non-Bid Species \$11,376.00

Sale Administrator: Kinzer Hill

Total Acres: 39 Stumpage Down Payment: \$1,706.40

Expires: 3/15/2028 Performance Bond Payment: \$0.00

Operability: Harvest from: 12-1 - 3-15 Total Due: \$1,706.40

Comments: /// Shaded area to be cut. No harvesting from 3-15 to 12-1 without permission from forester. Sold on scale. Reserve conifers, oak and birch. No felling, skidding or limbing in seasonal wetlands.

Tract#:8 City/Twp: Salo Public Access

14547 E NW, NE NE, Sect. 22, Twp. 47, Rng. 22. NW NW, Sect. 23, Twp. 47, Rng. 22

Species Information:

ASPEN P/B 850 Cords @ \$20.00 \$17,000.00 MAPLE PULP 45 Cords @ \$10.00 \$450.00 P BIRCH P/B 20 Cords @ \$10.00 \$200.00

= Non-Bid Species; * = Sold Area Estimate & Non-Bid Species \$17,650.00

Sale Administrator: Kinzer Hill

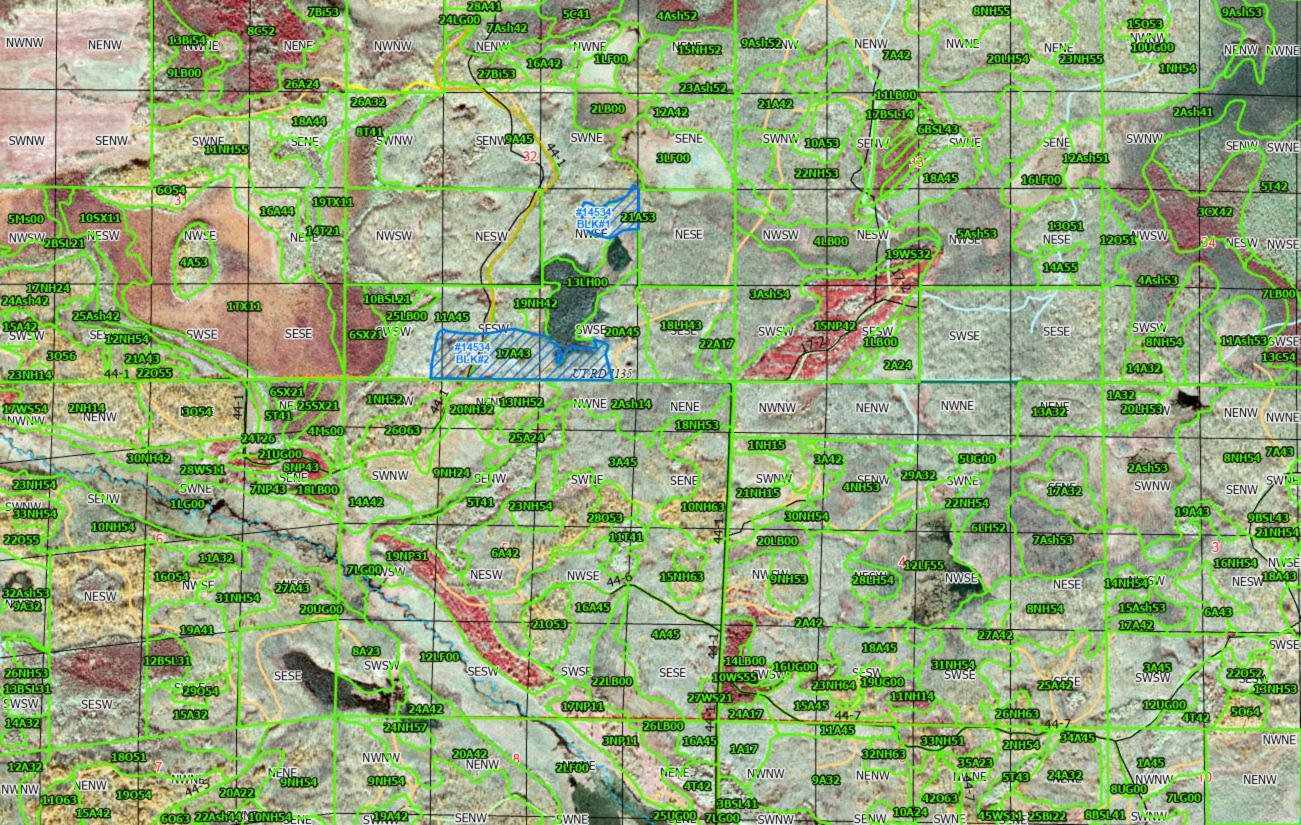
Total Acres: 27 Stumpage Down Payment: \$2,647.50

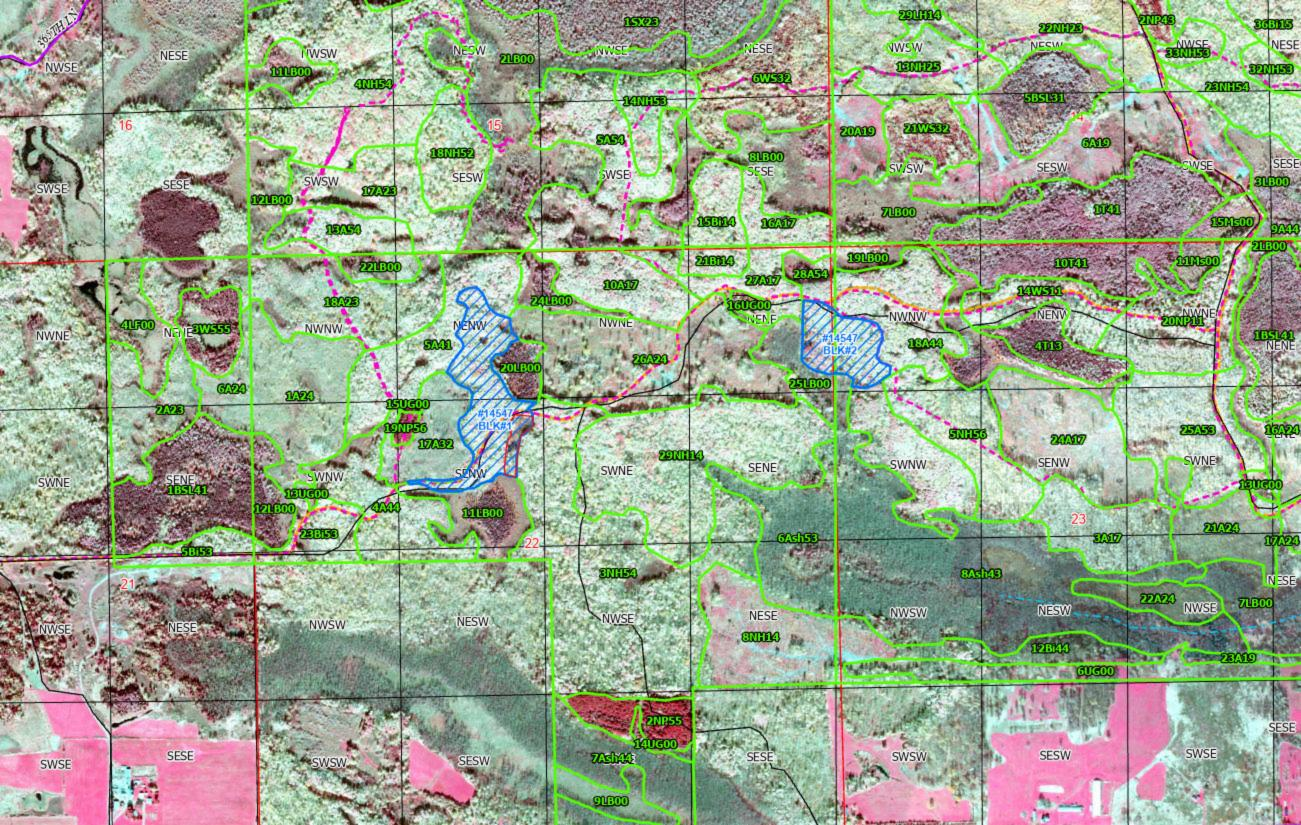
Expires: 3/15/2028 Performance Bond Payment: \$0.00

Operability: Harvest from: 7-1 - 3-15 Total Due: \$2,647.50

Comments: /// Shaded area to be cut. Dry summer chance. Sold on scale. Utilize to 4" top. Reserve oaks. Reserve

snag and den trees when possible. ATV trail regulations apply.





Tract#:9 City/Twp: Salo Public Access

14523 E SW, W SE, Sect. 25, Twp. 47, Rng. 22

Species Information:

| ASPEN P/B | 400 | Cords | @ | \$20.00 | \$8,000.00 |
|--------------|-----|-------|---|---------|------------|
| BASSWOOD P/B | 75 | Cords | @ | \$10.00 | \$750.00 |
| P BIRCH P/B | 70 | Cords | @ | \$10.00 | \$700.00 |
| MAPLE PULP | 60 | Cords | @ | \$10.00 | \$600.00 |
| ASH PULP | 15 | Cords | @ | \$4.00 | \$60.00 |

= Non-Bid Species; * = Sold Area Estimate & Non-Bid Species \$10,110.00

Sale Administrator: Kinzer Hill

Total Acres: 24 Stumpage Down Payment: \$1,516.50

Expires: 3/15/2028 Performance Bond Payment: \$0.00

Operability: Harvest from: 12-1 - 3-15 Total Due: \$1,516.50

Comments: /// Shaded area to be cut. Sold on scale. No harvesting from 3-15 to 12-1 without permission from forester. Reserve snag and den trees when possible. ATV/snowmobile trail regulations apply during season.

Tract#:10 City/Twp: Spalding Public Access

14561 W NE, SE NW, Sect. 10, Twp. 47, Rng. 23

Species Information:

| ASPEN P/B | 250 | Cords | @ | \$20.00 | \$5,000.00 |
|--------------|-----|-------|---|---------|------------|
| MAPLE P/B | 60 | Cords | @ | \$8.00 | \$480.00 |
| BASSWOOD P/B | 25 | Cords | @ | \$8.00 | \$200.00 |
| ASH PULP | 8 | Cords | @ | \$4.00 | \$32.00 |

= Non-Bid Species; * = Sold Area Estimate & Non-Bid Species \$5,712.00

Sale Administrator: Kinzer Hill

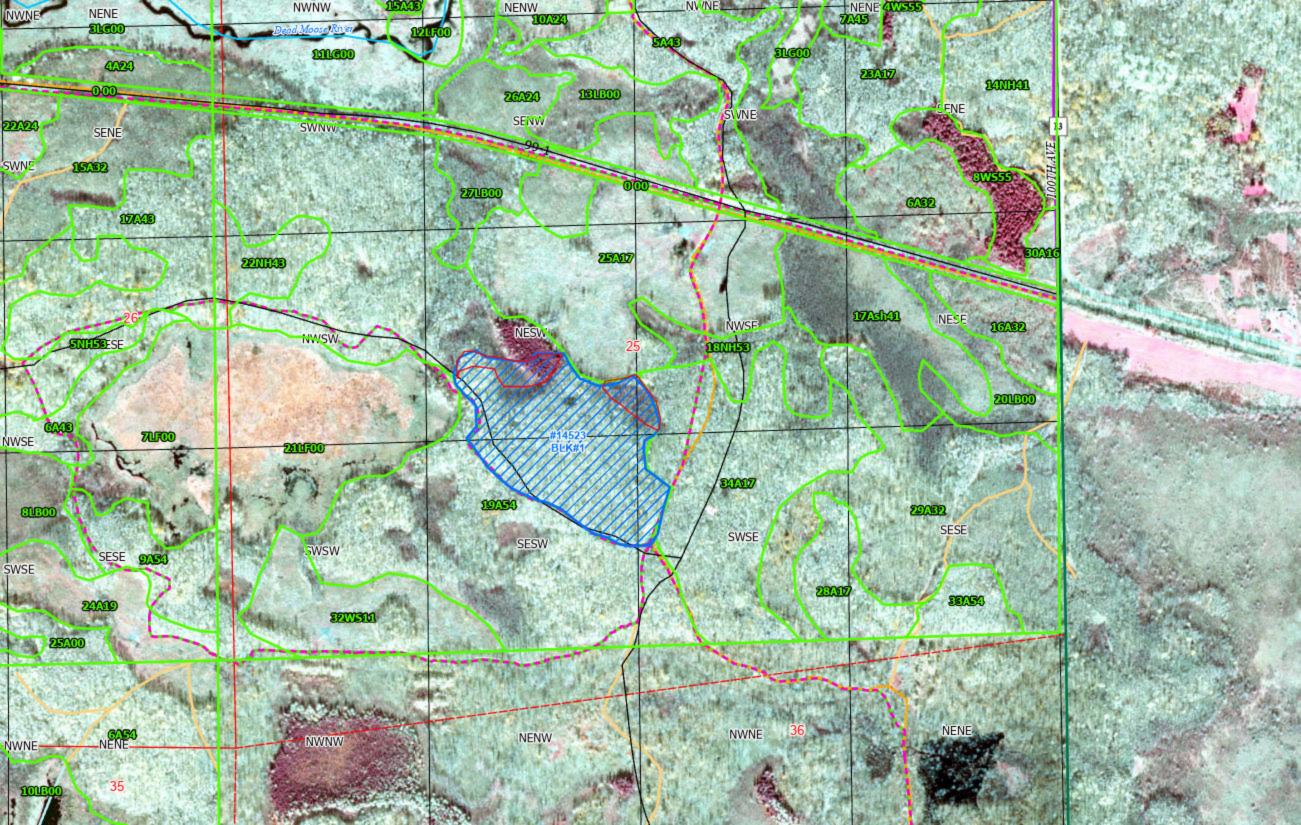
Total Acres: 19 Stumpage Down Payment: \$856.80

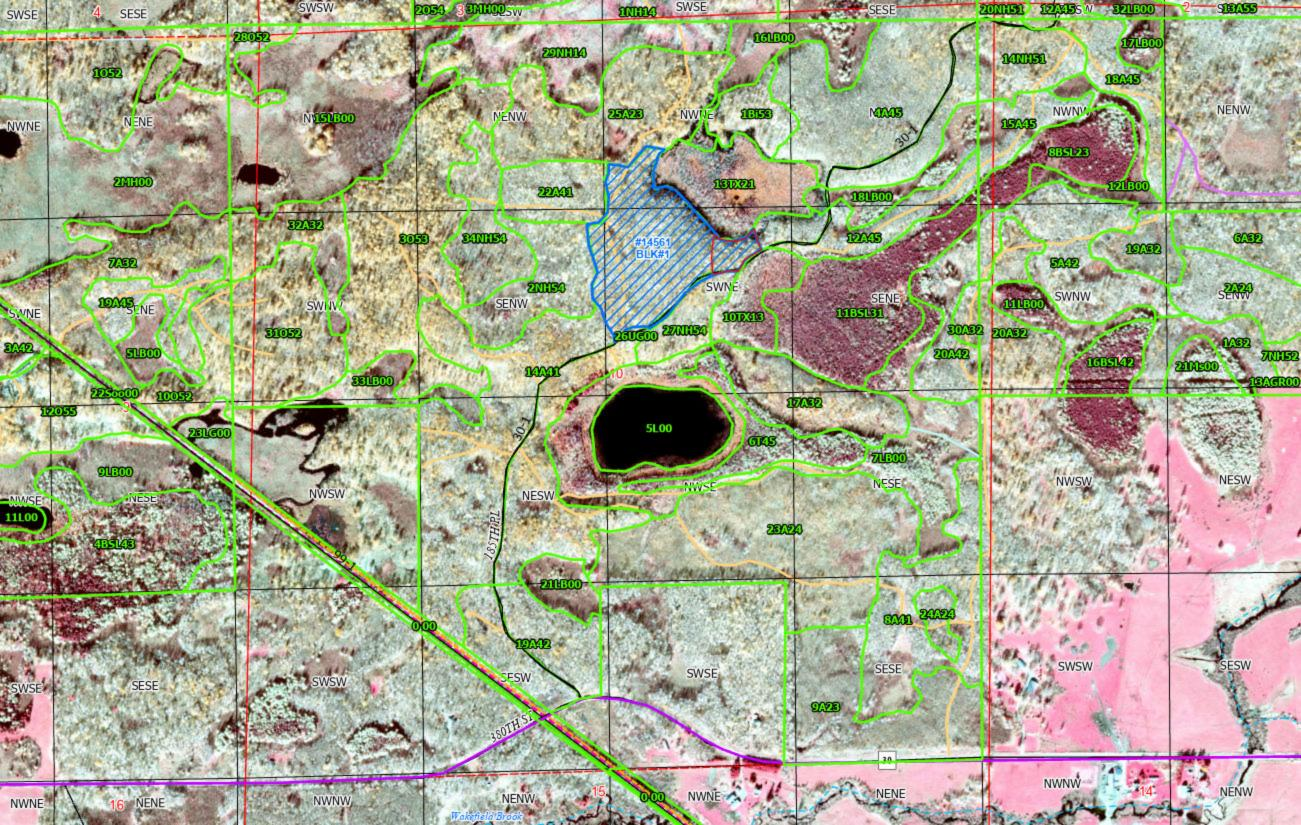
Expires: 3/15/2028 Performance Bond Payment: \$0.00

Operability: Harvest from: 7-1 - 3-15 Total Due: \$856.80

Comments: ///Shaded area to be cut. Sold on scale. Dry summer chance. Reserve oak and paper birch. Reserve

snag and den trees when possible. No cutting from 3-15 to 12-1 unless approved by forester.





Tract#:11 City/Twp: Unorganized

14535 N NE, NE NW, NW NW, Sect. 10, Twp. 48, Rng. 27. NW NE, E NW, SW NE, SE NW, SW1/4, Sect. 2, Twp. 48, Rng. 27.

Public Access

SE SE, S SE, S SW, SW SE, Sect. 3, Twp. 48, Rng. 27

Species Information:

| MAPLE PULP | 1,130 | Cords | @ | \$9.50 | \$10,735.00 |
|--------------|-------|-------|---|---------|-------------|
| BASSWOOD P/B | 650 | Cords | @ | \$9.50 | \$6,175.00 |
| ASPEN P/B | 430 | Cords | @ | \$20.00 | \$8,600.00 |
| ASH P/B | 190 | Cords | @ | \$9.50 | \$1,805.00 |
| P BIRCH P/B | 105 | Cords | @ | \$9.50 | \$997.50 |
| OAK P/B | 80 | Cords | @ | \$9.50 | \$760.00 |

= Non-Bid Species; * = Sold Area Estimate & Non-Bid Species \$29,072.50

Sale Administrator: Kinzer Hill

Total Acres: 187 Stumpage Down Payment: \$4.360.87

Expires: 3/15/2028 Performance Bond Payment: \$0.00

Operability: Harvest from: 12-1 - 3-15 Total Due: \$4,360.87

Comments: ///Shaded area to be cut. Dry summer chance. Blocks 1 and 4 are patch cuts. There are 19 holes in block 1 and 14 in block 4, cut 82' around the center tree painted in blue. Blocks 2 and 5 are clearcuts. Block 3 is a first entry shelterwood with reserve trees and reserve patches painted in blue. Sold on scale. No harvesting from 3-15 to 12-1 without permission from forester. Reserve snag and den trees when possible. Reserve conifers. ATV and snowmobile trail regulations apply during season.

Public Access City/Twp: Cornish Tract#:12

14584 SE NE, NE SE, N SE, SE NE, W NE, Sect. 9, Twp. 51, Rng. 23

Species Information:

| R PINE P/B | 130 | Cords | @ | \$30.00 | \$3,900.00 | |
|-------------|-----|-------|---|---------|------------|---------------|
| ASPEN P/B | 80 | Cords | @ | \$20.00 | \$1,600.00 | |
| MXD HWD P/B | 17 | Cords | @ | \$10.00 | \$170.00 | Area Estimate |

\$5,670.00 # = Non-Bid Species; * = Sold Area Estimate & Non-Bid Species

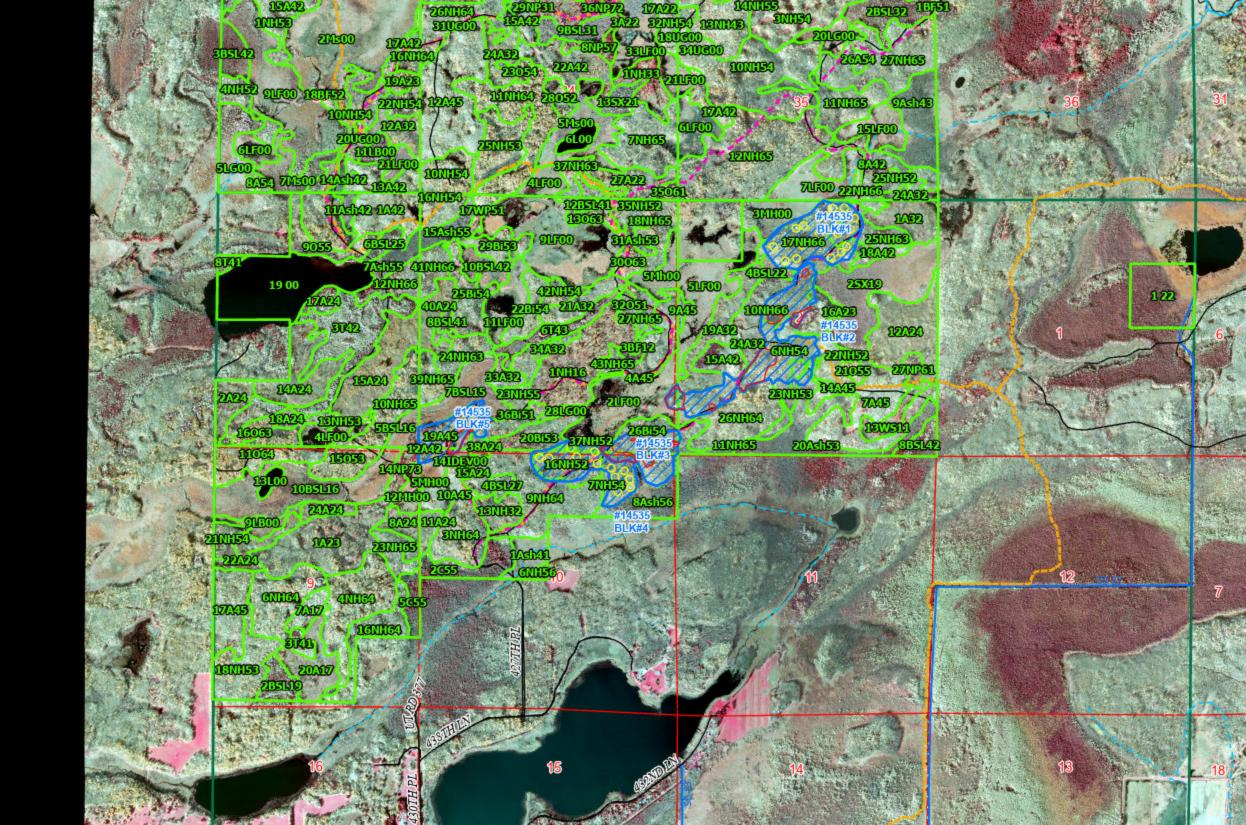
Sale Administrator: Dan Gordon

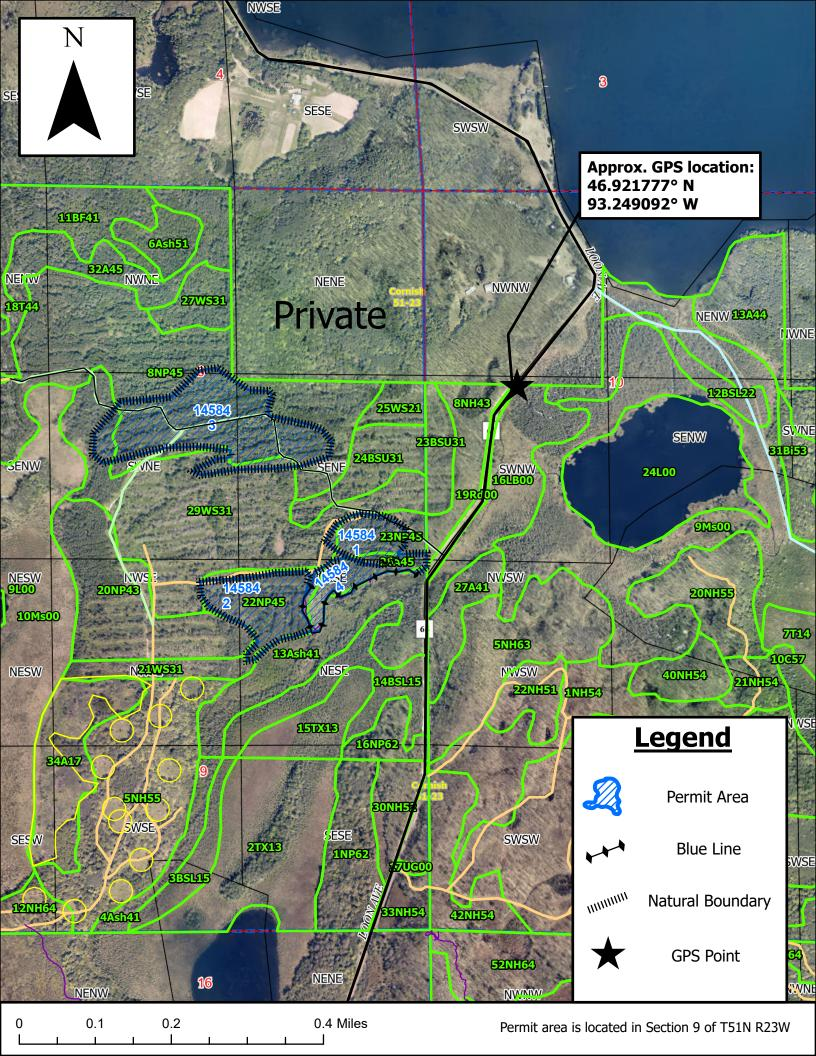
Total Acres: 29 Stumpage Down Payment: \$850.50

Expires: 3/15/2028 Performance Bond Payment: \$0.00

Operability: Summer Sale: 7/1 - 3/15 Total Due: \$850.50

Comments: /// - blue shaded area to be harvested. Sale is 4 blocks. Blocks 1 - 3 are pine thinnings. Block 4 is a clearcut with reserves (reserve oak near the forest rd. and conifer throughout). Utilize to a 4" top. No damage to reserved trees. Snag and den trees left where possible (unless marked with orange paint). All species sold on scale. Summer sale. No cutting 3/15 to 7/1. Mxd Hwds - 5 cds birch, 5 cds maple, 3.5 cds basswood, 3.5 cds oak.





Tract#:13 City/Twp: Cornish Public Access

14557 S SW, Sect. 21, Twp. 51, Rng. 23.

NW NE, NE NW, Sect. 28, Twp. 51, Rng. 23

Species Information:

ASPEN P/B 340 Cords **@** \$20.00 \$6,800.00 MAPLE P/B 235 Cords (a) \$8.00 \$1,880.00 180 Cords @ MXD HWD P/B \$12.00 \$2,160.00 Area Estimate

= Non-Bid Species; * = Sold Area Estimate & Non-Bid Species \$10,840.00

Sale Administrator: Ryan Mackey

Total Acres: 34 Stumpage Down Payment: \$1,626.00

Expires: 3/15/2028 Performance Bond Payment: \$0.00

Operability: Summer Sale: 7/1 - 3/15 *Total Due:* \$1,626.00

Comments: Blue ///- Shaded areas to be clearcut. Conifer is to be reserved. No damage to reserved trees. Utilize to a 4" top. Aspen and maple sold on scale and mixed hardwoods sold on area estimate. Snag and den trees left where possible. No cutting between 3/15 - 7/1. Mxd Hwds - Basswood (45 cds - 18% Bolts) Red Oak (55 cds - 30% Bolts) and Paper Birch (80 cds - 8% Bolts)

Tract#:14 City/Twp: Cornish Public Access

14545 N NE, Sect. 22, Twp. 51, Rng. 23

Species Information:

ASPEN P/B 235 Cords @ \$20.00 \$4,700.00 MXD HWD P/B 115 Cords @ \$12.00 \$1,380.00 Area Estimate

= Non-Bid Species; * = Sold Area Estimate & Non-Bid Species \$6,080.00

Sale Administrator: Ryan Mackey

Total Acres: 14 Stumpage Down Payment: \$912.00

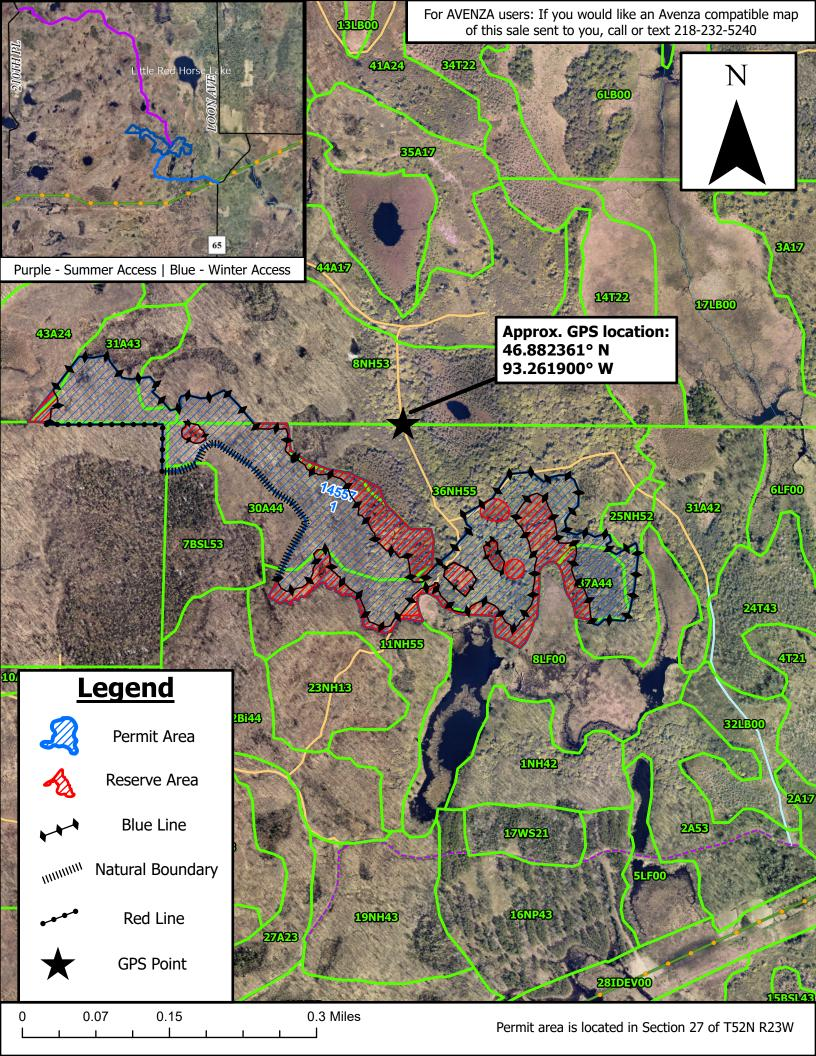
Expires: 3/15/2028 Performance Bond Payment: \$0.00

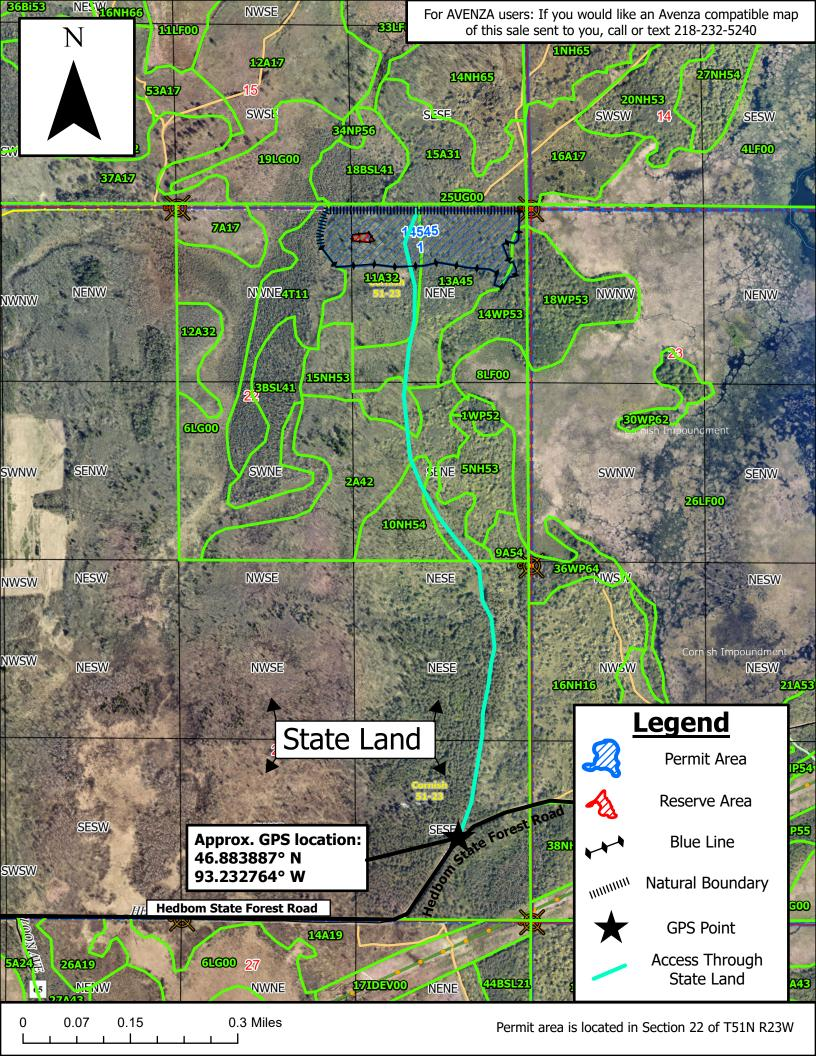
Operability: Early winter access: 12/1 - 3/15 Total Due: \$912.00

Comments: The blue /// shaded area is to be clearcut. Conifers are reserved, a reserve area exists and is painted out in blue. BOUNDARIES: North boundary of the permit area is the existing trail. The eastern and southern boundaries are marked with blue paint. The western boundary is a natural boundary of lowland conifers.

No damage to remaining trees. Utilize to a 4" top. No harvesting from 3-15 to 12-1 unless approved by forester. Aspen sold on scale. Hardwoods sold on area estimate. Snag and den trees left where possible. Early winter sale. With a fair amount of road work, dry summer chance.

MXD HWDS includes paper birch (65 cds - 29% bolts), red maple (28 cds), basswood (11 cds - 28% bolts), ash (3 cds), and red oak (8 cds).





Tract#:15

City/Twp: Unorganized - Lemay, Unorganized - Shovel Lk

Public Access

14515

NW NW, Sect. 1, Twp. 51, Rng. 27. NE NE, SE NE, Sect. 2, Twp. 51, Rng. 27. SE SE, Sect. 35, Twp. 52, Rng. 27. SW SW, Sect. 36, Twp. 52, Rng. 27

Species Information:

ASPEN P/B 310 Cords \$20.00 \$6,200.00

MXD HWD P/B 120 Cords Area Estimate (a) \$7.50 \$900.00

= Non-Bid Species; * = Sold Area Estimate & Non-Bid Species \$7,100.00

Sale Administrator: Dan Gordon

Total Acres: 18.7 Stumpage Down Payment: \$1,065.00

Expires: 3/15/2028 Performance Bond Payment: \$0.00

\$1,065.00 Operability: Summer Sale: 7/1 - 3/15 Total Due:

Comments: /// - Shaded area to be clearcut. No damage to remaining trees. Utilize to a 4" top. The permit includes two blocks with the same silvicultural prescription. Snag and den trees left where possible. Aspen sold on consumer scale. Mxd Hwds sold on area estimate (basswood 42 cds, red maple 32 cds, bur oak 24 cds, ash 15 cds, and paper birch 7 cds). Soo line permit required. No cutting from 3-15 to 7-1 unless approved by forester.

City/Twp: Unorganized - Lemay Public Access Tract#:16

14549 S NE, Sect. 3, Twp. 51, Rng. 27

Species Information:

ASPEN P/B 350 Cords \$20.00 \$7,000.00

MXD HWD PULP Cords \$8.00 \$40.00 Area Estimate

\$7,040.00 # = Non-Bid Species; * = Sold Area Estimate & Non-Bid Species

Sale Administrator: Dan Gordon

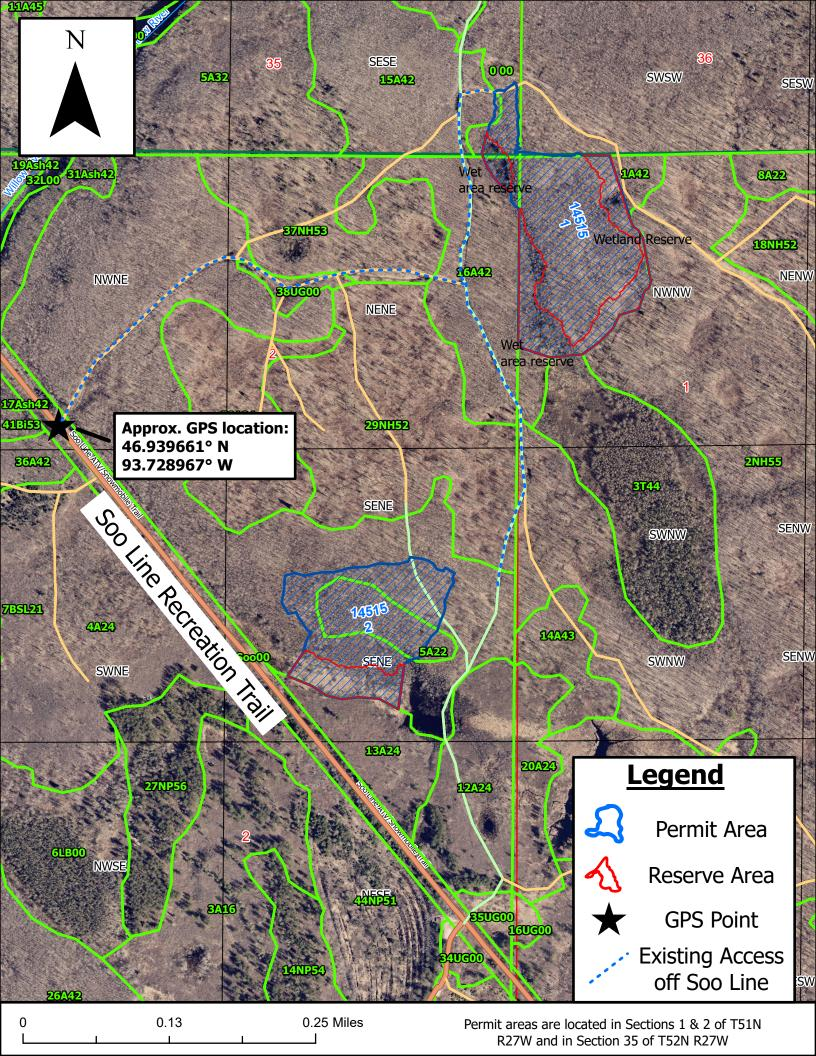
Total Acres: 10 Stumpage Down Payment: \$1,056.00

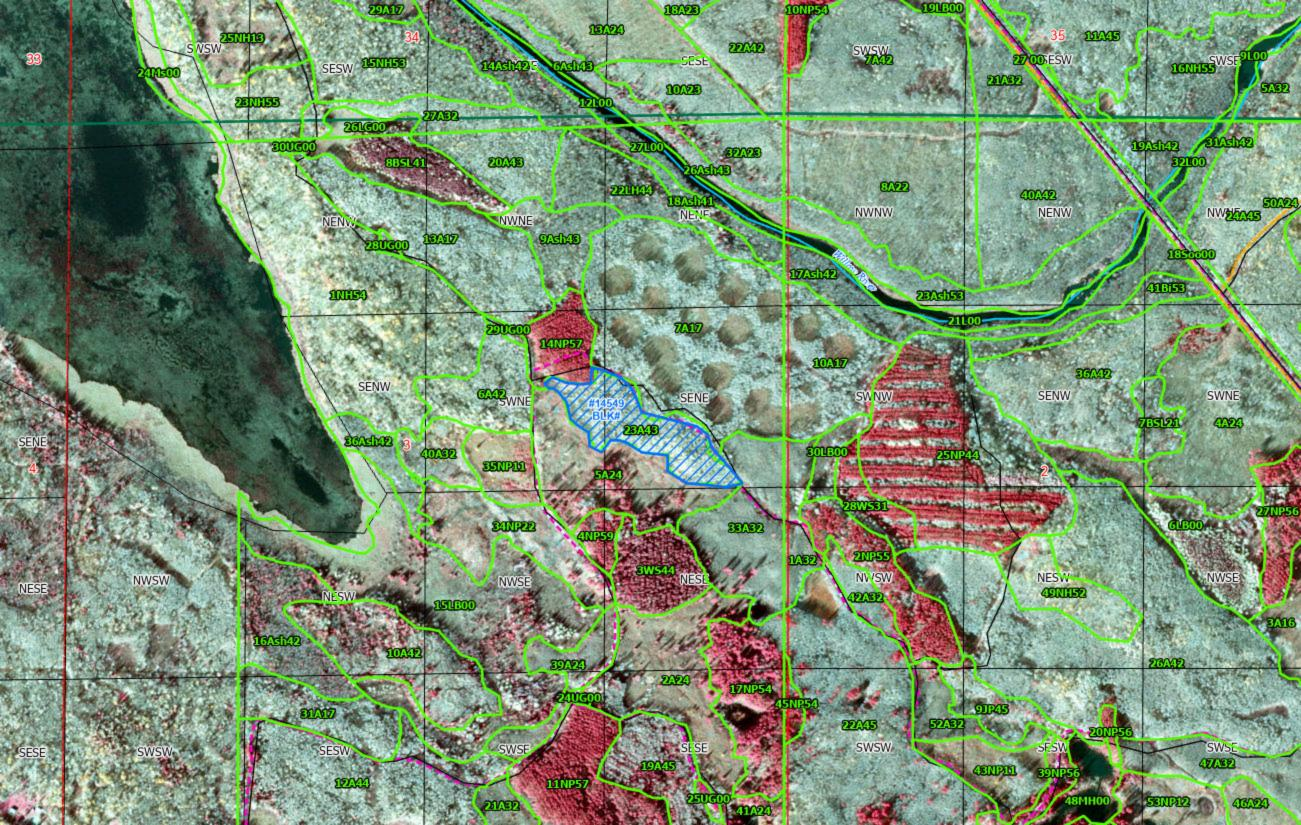
Expires: 3/15/2028 Performance Bond Payment: \$0.00

Operability: Harvesting From: 12-1 - 3-15 Total Due: \$1,056.00

Comments: ///- Area is to be clearcut. Utilize to a 4" top. Aspen sold on scale and hardwood sold on area estimate. ATV trail needs to be signed when cutting. Den and snag trees left where possible. Mxd Hwds - paper birch 3 cds,

maple 2 cds.





Tract#:17 City/Twp: Unorganized - Lemay Public Access

14524 NW NE, NE NW, SW NE, NW NE, Sect. 10, Twp. 51, Rng. 27. SE SW, SW SE, Sect. 3, Twp. 51, Rng. 27

Species Information:

ASPEN P/B 525 Cords @ \$20.00 \$10,500.00 MXD HWD P/B 177 Cords @ \$10.00 \$1,770.00

= Non-Bid Species; * = Sold Area Estimate & Non-Bid Species \$12,270.00

Sale Administrator: Ryan Mackey

Total Acres: 33 Stumpage Down Payment: \$1,840.50

Expires: 3/15/2028 Performance Bond Payment: \$0.00

Operability: Early winter sale: 12/1 - 3/15 Total Due: \$1,840.50

Comments: Likely early winter sale. Possible dry summer chance. ///-Shaded area to be cut.

Block 1 - Use natural features for boundary. The skid trail to the west, the forest road to the north, and young aspen regeneration to the west, east, and south will serve as boundaries (see sale map). Reserve areas are painted with blue paint as well as a small portion of the boundary to the south (see sale map). Conifer is reserved in this block, a clearcut area.

Block 2 - 7 regeneration holes, all 7 marked with blue painted center tree (cut 82' from center tree) flagging was hung on the boundary of a number of the patch cuts, but not all.

Block 3 - Boundary of block 3 has blue line, red line, and natural boundary (see sale map). Conifer is reserved in this block, a clearcut area. No damage to remaining trees. Utilize to a 4" top. No harvesting from 3-15 to 12-1 unless approved by forester. No skidding through or felling in regeneration areas. Sold Subject to Scale.

Mxd Hwds - 50 cds basswood, 50 cds bur oak, 50 cds maple, 10 cds red oak, 10 cds ash & 7 cds birch.

Tract#:18 City/Twp: Unorganized - Lemay Public Access

14551 W NE, N SE, Sect. 22, Twp. 51, Rng. 27

Species Information:

ASPEN P/B 460 Cords @ \$20.00 \$9,200.00 MXD HWD PULP 10 Cords @ \$8.00 \$80.00 Area Estimate

= Non-Bid Species; * = Sold Area Estimate & Non-Bid Species \$9,280.00

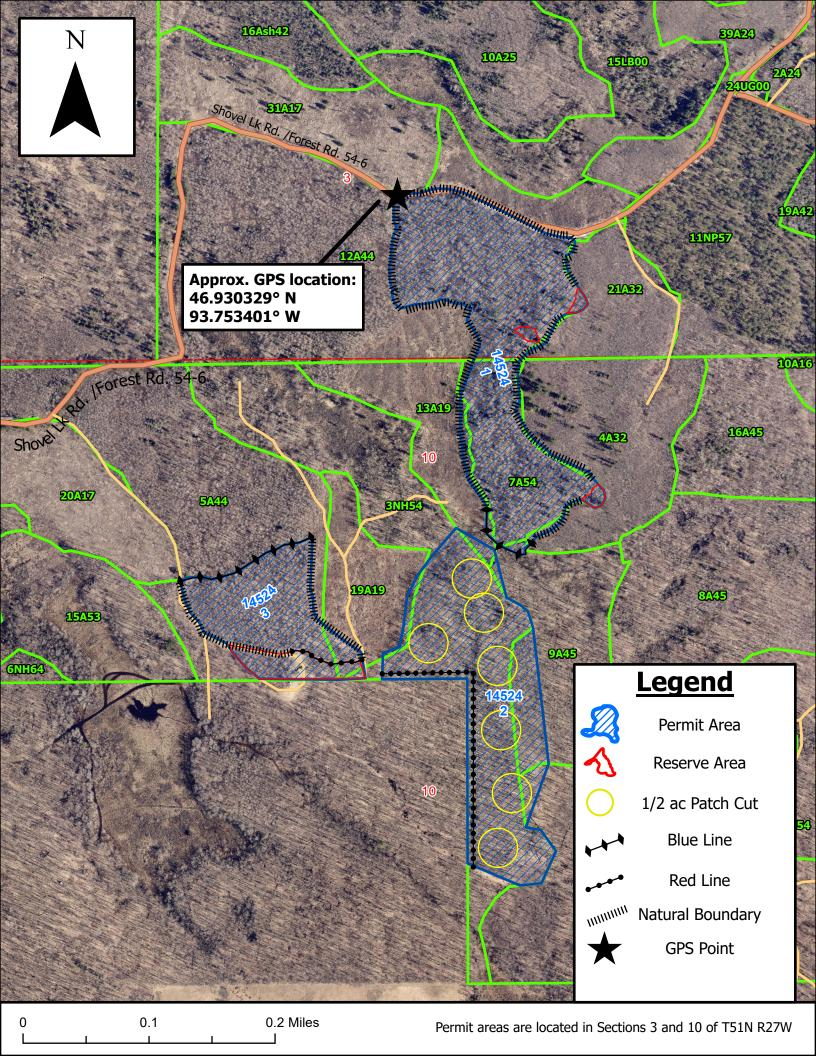
Sale Administrator: Dan Gordon

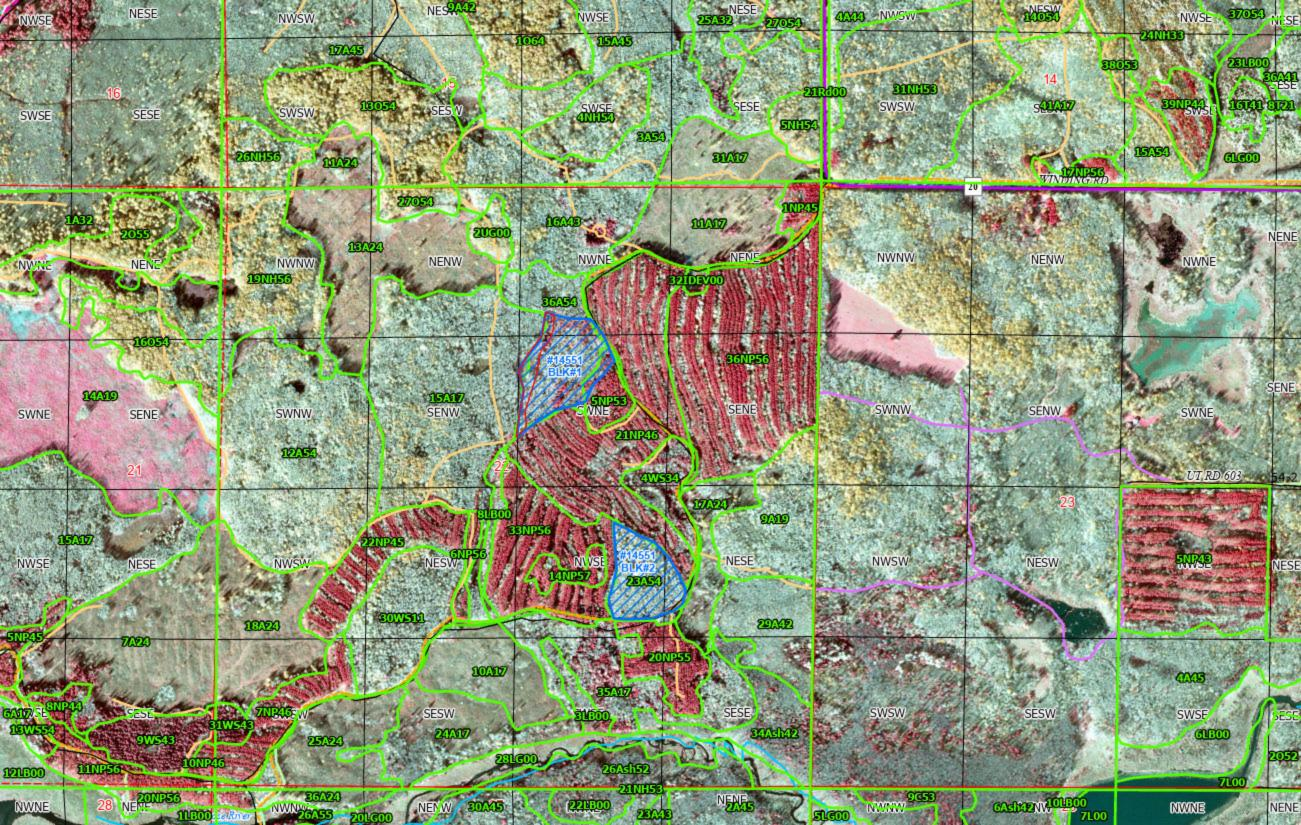
Total Acres: 19.8 Stumpage Down Payment: \$1,392.00

Expires: 5/13/2026 Performance Bond Payment: \$0.00

Operability: Harvesting From: 7-1 - 3-15 Total Due: \$1,392.00

Comments: ///- Shaded areas to be cut, Block 1 conifers are reserved and Block 2 oak is reserved. No damage to reserved trees. Utilize to a 4" top. Aspen sold on scale and hardwoods sold on area estimate. Snag and den trees left where possible. No cutting between 3-15 to 7-1 unless approved forester. Mxd Hwds - maple 8 cds, basswood 2 cds.





Tract#:19 City/Twp: Hill Lake Public Access

14513 N SE, SW SE, Sect. 6, Twp. 52, Rng. 26

Species Information:

| ASPEN P/B | 310 | Cords | @ | \$20.00 | \$6,200.00 | |
|-----------------|-----|-------|---|---------|------------|---------------|
| MXD HWD P/B | 95 | Cords | @ | \$9.50 | \$902.50 | Area Estimate |
| MAPLE PULP | 95 | Cords | @ | \$8.00 | \$760.00 | |
| P BIRCH P/B | 45 | Cords | @ | \$12.50 | \$562.50 | |
| BALSAM FIR PULP | 7 | Cords | @ | \$12.00 | \$84.00 | Area Estimate |
| W SPRUCE P/B | 5 | Cords | @ | \$22.50 | \$112.50 | Area Estimate |

= Non-Bid Species; * = Sold Area Estimate & Non-Bid Species \$8,621.50

Sale Administrator: Dan Gordon

Total Acres: 31 Stumpage Down Payment: \$1,293.22

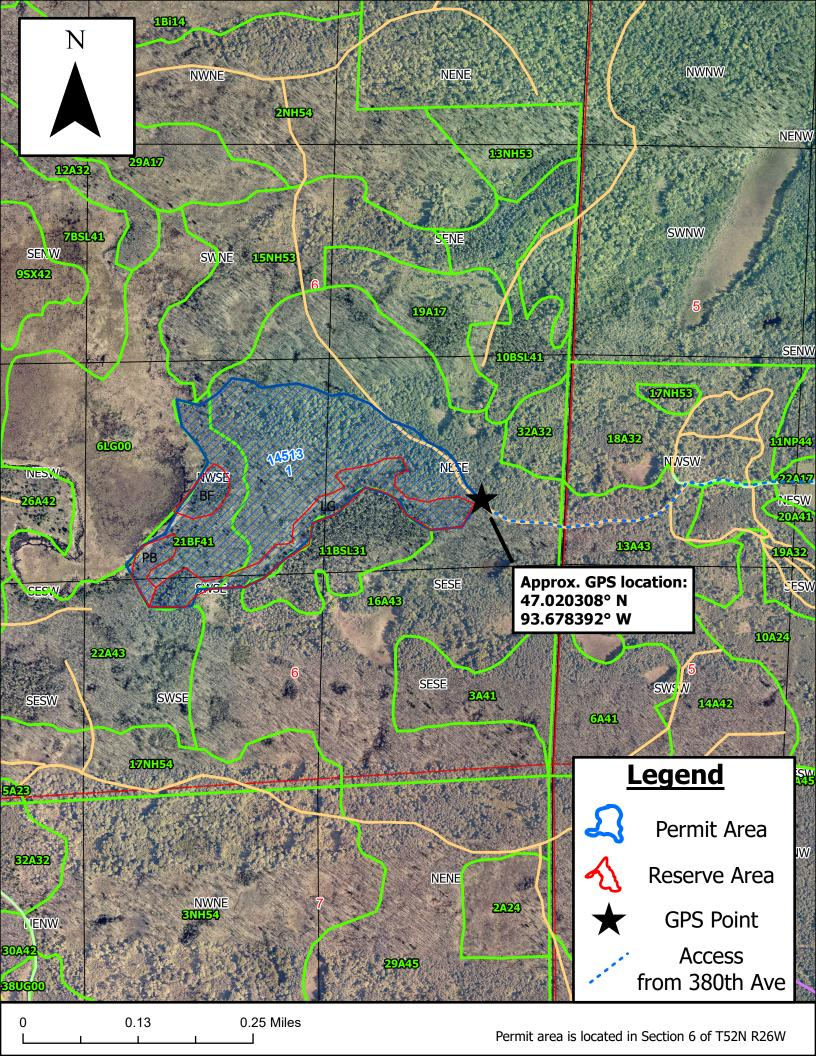
Expires: 3/15/2028 Performance Bond Payment: \$0.00

Operability: Early Winter Access/ Dry Total Due: \$1,293.22

Summer Chance

Comments: /// Shaded area to be cut. No damage to remaining trees. Utilize to a 4" top. No harvesting from 3-15 to 12-1 unless approved by forester. Aspen, birch, and maple sold subject to scale. All other species sold as area estimate. Snag and den trees left where possible. Dry summer chance.

Mxd Hwds includes basswood (37 cds - 23% Bolts) ash (10 cds) bur oak (45 cds - 14% Bolts) red oak (3 cds - 50% bolts)



REGULAR AUCTION SALE SUMMARY

| REGULAR AUCTION SALE SUMMARY | | | Planned Auction Date: | 5/13/2024 | |
|------------------------------|-------------|------------------|-----------------------|------------------|--|
| Product | | Amount Set-Up | Appraised Value \$ | Average Price | |
| ASH PULP | | 23 | \$92.00 | \$4.00 | |
| ASH P/B | | 325 | \$2,651.25 | \$8.16 | |
| ASPEN P/B | | 6,420 | \$128,400.00 | \$20.00 | |
| BALSAM FIR PULP | | 7 | \$84.00 | \$12.00 | |
| BASSWOOD PULP | | 2 | \$16.00 | \$8.00 | |
| BASSWOOD P/B | | 915 | \$8,793.75 | \$9.61 | |
| P BIRCH P/B | | 403 | \$3,989.75 | \$9.90 | |
| MAPLE PULP | | 1,410 | \$13,185.00 | \$9.35 | |
| MAPLE P/B | | 740 | \$5,992.50 | \$8.10 | |
| MXD HWD PULP | | 15 | \$120.00 | \$8.00 | |
| MXD HWD P/B | | 839 | \$8,377.50 | \$9.99 | |
| OAK P/B | | 230 | \$2,595.00 | \$11.28 | |
| W SPRUCE P/B | | 5 | \$112.50 | \$22.50 | |
| R PINE P/B | | 260 | \$8,450.00 | \$32.50 | |
| | Total Cords | 11,594 | \$182,859.25 | | |

Grand Total:

\$182,859.25

Number of Tracts: 19 659.47 Acres Set-Up: Average Sale Value: \$9,624.17